

ZONING DIVISION 200 S. Hamilton Road Gahanna, Ohio 43230 614-342-4025 zoning@gahanna.gov www.gahanna.gov

CONDITIONAL USE APPLICATION

Project/Property Address or Location: 5847 Taylor Road; 5875 Taylor Road			Project Name/Business Name: VRGII Residential Project			
Parcel ID		Zoning Designation:		Total Acreage:		
	00110: 025-013635 sls pending Subdivision w/o Plat app)	OCT; PID (Rez	1.59			
Proposed				30 mm of 4 factors		
	g Single Family as conditio	nal use, per 11.4	7.04(a)(1)			
COOKIII	g onigio i army de contante	,,,,,,,,,,,,,,,,,,,,,,,,,,,,,,,,,,,,,,,	()()			
			,			
5.00	SE ONLY – Conditional Use:	0.1				
1147	04(a)(i) - Detached	Single Family	/			
APPLICA	NT Name-do <u>not</u> use a business nan	ne:	Applicant Address:			
	an Fromm		919 Old Henderson Road Columbus OH 43220			
			Applicant Phone No.:			
	ifromm@valuerecovery.com			614-324-5959 x. 2087		
-	S Name (if applicable):	1 y . 00111	014 021 0000 X. 2007			
		11 11 0				
Valu	ie Recovery Gro	up II, LLC				
ADDITIONAL CONTACTS Please List Primary Contact for Corresp Name(s):		ondence (please list all applicable contacts) Contact Information (phone no./email):				
Tom Warner Advanced Civil Design		614-428-7743				
Tom warrer Advanced on Doorgin		twarner@advancedcivildesign.com				
			1			
PROPERTY OWNER Name: (if different from Applicant)						
PROPER	TY OWNER Name: (if different from /	\pplicant)	Property Owner Co	ontact Information (phone no./email):		
PROPER	TY OWNER Name: (if different from A	Applicant)	Property Owner Co	ontact Information (phone no./email):		
PROPER	TY OWNER Name: (if different from /	(Applicant)	Property Owner Co	ontact Information (phone no./email):		
				ontact Information (phone no./email): 5 HAVE BEEN COMPLETED (see page 2)		
APPLICA	NT SIGNATURE BELOW CONFIR	MS THE SUBMISSIO	ON REQUIREMENTS	S HAVE BEEN COMPLETED (see page 2) the best of my knowledge, and that		
APPLICA I certify the proje	NT SIGNATURE BELOW CONFIR that the information on this ap ect as described, if approved,	MS THE SUBMISSIO	ON REQUIREMENTS			
APPLICA	NT SIGNATURE BELOW CONFIR that the information on this ap ect as described, if approved,	MS THE SUBMISSIO	ON REQUIREMENTS	the best of my knowledge, and that h the conditions and terms of that		
APPLICA I certify the project approved	NT SIGNATURE BELOW CONFIR that the information on this ap ect as described, if approved,	PRIMS THE SUBMISSION Plication is completed will be completed	ON REQUIREMENTS	S HAVE BEEN COMPLETED (see page 2) the best of my knowledge, and that		
APPLICA I certify the project approved	NT SIGNATURE BELOW CONFIR that the information on this ap ect as described, if approved, il.	PRIMS THE SUBMISSION Plication is completed will be completed	ON REQUIREMENTS	the best of my knowledge, and that h the conditions and terms of that		
APPLICA I certify the project approvation Applicant	NT SIGNATURE BELOW CONFIR that the information on this ap ect as described, if approved, il.	plication is completed	ON REQUIREMENTS te and accurate to in accordance with	the best of my knowledge, and that h the conditions and terms of that Date: 7/28/2021		
APPLICA I certify the project approved	NT SIGNATURE BELOW CONFIR that the information on this ap ect as described, if approved, il.	PRIMS THE SUBMISSION Plication is completed will be completed	DN REQUIREMENTS the and accurate to in accordance with	the best of my knowledge, and that h the conditions and terms of that		



CONDITIONAL USE APPLICATION

TO BE COMPLETED/SUBMITTED BY	
1. Have you gone through the Area C	
Area Commission Meeting date hel	
2. Review Gahanna Code Chapter 1	169 (visit <u>www.municode.com)</u>
3. Legal description of property certif	fied by registered surveyor (11"x17")
4. Statement of the proposed use of t	the property
5. Statement of the necessity or desire	ability of the proposed use to the neighborhood or community
6. Statement of the relationship of the	e proposed use to adjacent property & land use
7. Plot Plan including the following: (1	1"X17" preferred)
- The boundaries and dimensions o	f the lot
- The size and location of existing	and proposed buildings and/or structures
- The proposed use of all parts of	the lot, buildings and/or structures, including access ways, walks, off-
street parking and loading space	es, and landscaping
- The relationship of the proposed	development to the applicable development standards
- The use of land and location of s	tructures on adjacent property
8. List of contiguous property owners	& their mailing address
9. One set of pre-printed mailing lab	els for all contiguous property owners
10. Application fee (in accordance with	the Building & Zoning Fee Schedule)
11. Application & all supporting docum	nents submitted in digital format
12. Application & all supporting docum	nents submitted in hardcopy format
13.Authorization Consent Form Comple	ete & Notarized (see page 3)

Please Note:

The Public Hearing will not occur until the City Of Gahanna Staff reviews the Application for Code Consistency.

Applications that are not consistent with the code will not be scheduled for hearing.

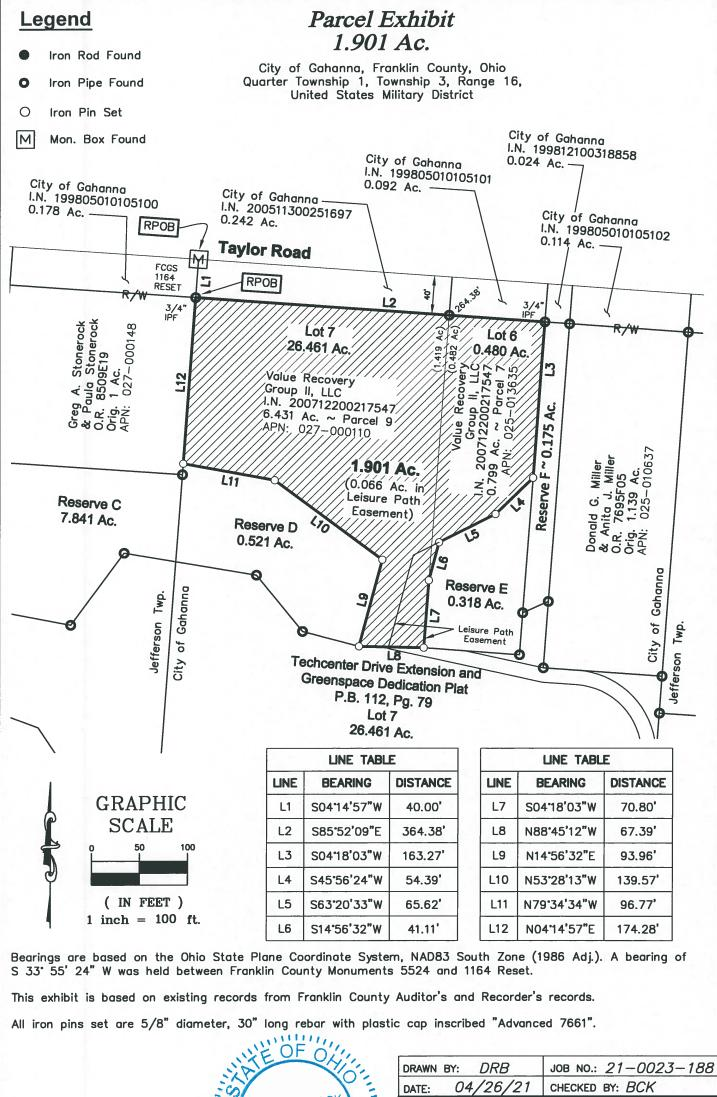


AUTHORIZATION CONSENT FORM

(must sign in the presence of a notary)

If you are filling out more than one application for the same project & address, you may submit a copy of this form with additional applications.

24	IF THE PROPERTY OWNER IS THE APPLICANT, SKIP TO NEXT SECTION						
PROPERTY OWNER	As the property owner/authorized owner's representative of the subject property listed on this application, hereby authorize the applicant/representative to act in all matters pertaining to the processing and approval of this application, including						
P.	(property owner name printed)						
	(property owner signature)	(date)					
Subscr	ibed and sworn to before me on this day of, 20						
itate d	ofCounty of	Stamp or Scol					
Votary	y Public Signature:	Stang or Sept					
voidi)							
plicant/Property Owner/Representative	and any proposed changes to the approval shall be submitted for review and approval AUTHORIZATION TO VISIT THE PROPERTY I hereby authorize City represents	•					
plicant/Prop	notice (if applicable) on the subject property as described. APPLICATION SUBMISSION CERTIFICATION I hereby certify that the informat and accurate to the best of my knowledge. Jordan Fromm, agent for Value Recovery Group II, (applicant/representative/property owner name printed)	LLC 6/1/2021					
Applicant/Prop	APPLICATION SUBMISSION CERTIFICATION I hereby certify that the informational accurate to the best of my knowledge. Jordan Fromm, agent for Value Recovery Group II,	tion on this application is complete					



DATE: 04/26/21 CHECKED BY: BCK

781 Science Boulevard, Suite 100
Gahanna, Ohio 43230
Ph 614.428.7750
CIVIL DESIGN
Fax 614.428.7755

ENGINEERS SURVEYORS

-0023-188\DWG\PRODUCTION

Parcel Description 1.901 Acres South of Taylor Road West of Taylor Station Road

-1-

Situated in the State of Ohio, County of Franklin, City of Gahanna, Quarter Township 1, Township 3, Range 16, United States Military District, being a 1.901 acre tract of land, said 1.901 acre tract being all of a 0.480 acre tract of land described as Lot 6 as numbered and delineated upon "Techcenter Drive Extension and Greenspace Dedication Plat" of record in Plat Book 112, Page 79, said 0.480 acre tract being part of a 0.799 acre tract of land described as Parcel 7 and conveyed to Value Recovery Group II, LLC of record in Instrument Number 200712200217547, said 1.901 acre tract also being part of a 6.431 acre tract of land described as Parcel 9 and conveyed to Value Recovery Group II, LLC of record Instrument Number 200712200217547, said Parcel 9 being part of a 26.461 acre tract of land described as Lot 7 as numbered and delineated upon said "Techcenter Drive Extension and Greenspace Dedication Plat", said 1.901 acre tract being more particularly described as follows:

Beginning for Reference at a found Franklin County Monument "FCGS 1164 Reset" being in the centerline of Taylor Road, being at the northwesterly corner of a 0.242 acre tract of land conveyed to the City of Gahanna of record in Instrument Number 200511300251697 and being at the northeasterly corner of a 0.178 acre tract of land conveyed to the City of Gahanna of record in Instrument Number 199805010105100;

Thence S **04° 14' 57"** W, along the westerly line of said 0.242 acre tract, along the easterly line of said 0.178 acre tract and across the right-of-way line of said Taylor Road, **40.00 feet** to a 3/4-inch iron pipe found at southwesterly corner of said 0.242 acre tract, at the northwesterly corner of said Lot 7, said Parcel 9, at the northeasterly corner of an Original 1 acre tract of land conveyed to Greg A Stonerock and Paula Stonerock of record in Official Record 8509E19, at the southeasterly corner of said 0.178 acre tract and being in the southerly right-of-way line of said Taylor Road, to the **True Point of Beginning**;

Thence S 85° 52' 09" E, along the southerly line of said 0.242 acre tract and a 0.092 acre tract of land conveyed to the City of Gahanna of record in Instrument Number 199805010105101, along the northerly line of said Lot 6 and Lot 7, Parcel 7 and Parcel 9 and along said right-of-way line, 364.68 feet to a 3/4-inch iron pipe found at a northeasterly corner of said Lot 6 and said Parcel 7, being the southeasterly corner of said 0.092 acre tract, being the southwesterly corner of a 0.024 acre tract of land conveyed to the City of Gahanna of record in Instrument Number 199812100318858 and being the northwesterly corner of said a 0.175 acre tract of land described as Reserve "F" as numbered and delineated upon said "Techcenter Drive Extension and Greenspace Dedication Plat" (passing a 3/4-inch iron pipe found at 264.38 feet at the common corner of said Lot 6 and said Lot 7);

Thence S 04° 18' 03" W, along the easterly line of said Lot 6 and said Parcel 7 and along the westerly line of said Reserve "F", 163.27 feet to an iron pin set at a northerly corner of a 0.318 acre tract of land described as Reserve "E" as numbered and delineated upon said "Techcenter Drive Extension and Greenspace Dedication Plat";

Thence along the common line of said Lot 6 and said Reserve "E" and across said Parcel 7, the following three (3) courses;

S 45° 56' 24" W, 54.39 feet to an iron pin set at an angle point thereof;

S 63° 20' 33" W, 65.62 feet to an iron pin set at an angle point thereof;

S 14° 56' 32" W, 41.11 feet to an iron pin set at a common corner thereof, being in the westerly line of said Parcel 7, being in the easterly line of said Lot 7 and said Parcel 9;

Parcel Description 1.901 Acres South of Taylor Road West of Taylor Station Road

Thence S 04° 18' 03" W, along the easterly line of said Lot 7 and said Parcel 9 and along the westerly line of said Parcel 7 and said Reserve "E", 70.80 feet to an iron pin set at a northeasterly corner of said Lot 7 and the southwesterly corner of said Parcel 7 and said Reserve "E;

Thence N 88° 45' 12" W, across said Lot 7 and said Parcel 9, 67.39 feet to an iron pin set at a northwesterly corner of Lot 7 and being the southeasterly corner of a 0.521 acre tract of land described as Reserve "D" as numbered and delineated upon said "Techcenter Drive Extension and Greenspace Dedication Plat";

Thence along the common line of said Lot 7 and said Reserve "D" and across said Parcel 9, the following three (3) courses;

N 14° 56' 32" E, 93.96 feet to an iron pin set at an angle point thereof;

N 53° 28' 13" W, 139.57 feet to an iron pin set at an angle point thereof;

N 79° 34' 34" W, 96.77 feet to an iron pin set at common corner of said Lot 7 and said Reserve "D", being in the westerly line of said Parcel 9 and being in the easterly line of said Original 1 acre tract;

Thence N 04° 14' 57" E, along the westerly line of said Lot 7 and said Parcel 9 and along the easterly line of said Original 1 acre tract, 174.28 feet to the True Point of Beginning.

Containing 1.901 acre, more or less, of which 0.066 acre is located in the Leisure Path Easement and 0.482 acre is out of APN: 025-013635 and 1.419 acres is out of APN: 027-000110. Subject to all legal easements, rights-of-way and restrictions.

The above description was prepared by Advanced Civil Design, Inc. on April 26, 2021 and is based on existing records from the Franklin County Auditor's and Franklin County Recorder's Office and actual field survey work completed by Advanced Civil Design, Inc.

All iron pins set and found are 5/8" diameter rebar, 30" long with plastic cap inscribed Advanced 7661 unless otherwise noted.

Bearings are based on the Ohio State Plane Coordinate System, NAD83 South Zone (1986 Adj.). A bearing of S 33° 55' 24" W was held between Franklin County Monuments 5524 and 1164

All references used in this description can be found at the Recorder's Office, Franklin County, Ohio.

ANCED CIVIL DESIGN, INC.

Douglas R. Hock, P.S. 7661

Z:\21-0023-188\survey\21-0023-188 1.901 ac parcel desc.doo

Statement of Proposed Use

Concurrent to this Conditional Use Application, VRGIILLC is seeking a rezoning on 1.901 acres with the addresses 5847 Taylor Road & 5875 Taylor Road. There will be five total parcels, four of which will retain residential use, and one which will be donated to the City for continuance of existing Conservation Zone. This Rezoning is for MR-1.

Currently, there is a Single Family residence on one of the four eventual parcels, at 5847 Taylor Road, and most recently was a Single Family residence on 5875 Taylor Road. The 5847 Taylor Road structure will likely continue to be a single family residence after the rezoning. Thus, a conditional use is needed to conform the property as Single Family. The three other parcels would need to have a conditional use for single family approved as well, to provide flexibility for the marketplace determine viability and demand for either a single family or a duplex product on the parcel.

Statement of the necessity or desirability of the proposed use to the neighborhood or community

Conditional Use approval of single family will only reduce the density of families on three undeveloped parcels of the 1.901 acres, if the eventual home-owner prefers to have a single, rather than two family, home.

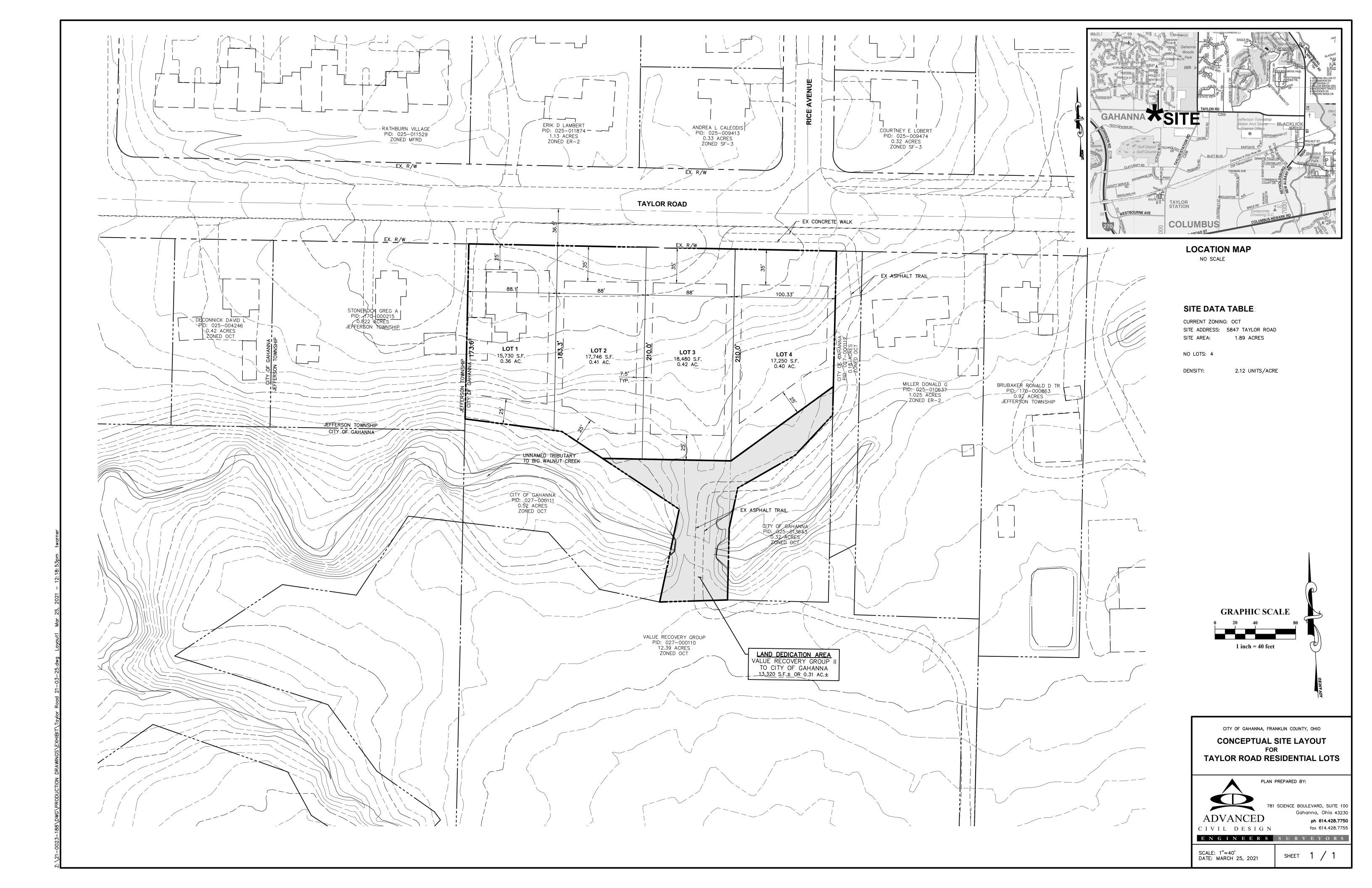
VRGII wants to provide Gahanna residents and prospective residents who are seeking additional housing options to have the flexibility of owning/renting a single family or a two-family property. VRGII believes that this flexibility is being demanded by this tightened housing market.

Conditional Use approval is appropriate to acknowledge the non-conforming existing single family use at the 5847 Taylor Road home.

Statement of the relationship of the proposed use to adjacent property and land use

Both the permitted and conditional uses of this zoning district are consistent with adjacent properties and land use.

MR-1, the zoning class that VRGII is seeking approval through rezoning, is consistent with the MFRD district to its north adjacency. A Single Family conditional use would make the sites consistent with properties adjacent to the north, west, and east, which are SF-3 or ER-1.



Adjacent Property Owners - Variance Application - 5847 and 5875 Taylor Road

Name	Street Address	City	State	Zip Code
Greg Stonerock	5829 Taylor Road	Gahanna	Ohio	43230
City of Gahanna	200 S. Hamilton Road	Gahanna	Ohio	43230
Erik Lambert	5866 Taylor Road	Gahanna	Ohio	43230
Andrea Caleodis	1271 Rice Avenue	Gahanna	Ohio	43230
Courtney Lobert	1270 Rice Avenue	Gahanna	Ohio	43230



September 1, 2021

Value Recovery Group II LLC LLC 919 Old Henderson Rd Columbus, OH 43220

RE: Project 5847-5875 Taylor Rd Conditional Use

Dear Value Recovery Group II LLC LLC:

The following comments were generated from the review of the submitted plans and documents for the referenced project.

Fire District

- 1. No issues were found during your plan review. If you have any questions please contact the Mifflin Township Fire Department.
- 2. Jefferson Township Fire Department, Fire Prevention Bureau has no issues or cause for concern With the application submitted for 5847 Taylor Road. Please contact the Fire Prevention Bureau if you have any questions.

Building

3. No comments.

Parks

4. No Comment Per Julie Predieri

Planning

5. Informational Comment - Staff has no objections with the requested conditional use to permit single family residential within the MR-1 zone district.

If you have any comments or questions, please contact me at kelly.wicker@gahanna.gov or (614) 342-4025.

Sincerely,

Kelly Wicker Planning and Zoning Coordinator



STAFF REPORT

Summary

A rezoning from Office, Commerce, and Technology (OCT) and Planned Industrial Development (PID) to MR-1 residential has been requested. The request is to rezone 1.59 acres to permit the development of the property with residential. MR-1 permits duplexes by right and single family with a conditional use. Two companion applications have been requested, a conditional use and a variance. Please see below for additional details regarding those applications.

At this time, the applicant anticipates dividing the property to create four lots. All lots would be a minimum of 1/3 of an acre. This far exceeds the minimum lot size requirements of MR-1. It is also anticipated that the applicant will donate a portion of the property to the City in order to connect a small gap in the Central Park Reserve. See map below for additional details regarding the Central Park Reserve.

Please be aware that additional applications will be required if the rezoning, conditional use, and variance(s) are approved. Specifically, a subdivision without plat is required. This means that site layout, setbacks, lot size, etc are further refined through this application.

Land Use Plan

The Comprehensive Land Use Plan designates the property as professional office. Surrounding properties are designated Industrial, low density residential, medium density residential, and parkland. Recommended uses of professional office include office, medical office, and hospitals.

The property is also located with the South Gateway Focus Area. Residential uses are discouraged in this area except for properties designated mixed use and fronting I-270 (Crescent at Central Park) or when abutting existing neighborhoods.

The Land Use Plan makes recommendations. It does not mandate a specific use or intensity. The land use plan also goes into detail about the age of existing residential, the lack of new residential, and the need for new residential.

Rezoning

Planning Commission shall consider the following elements, among other criteria, when deciding the proposed change:

1. Consistency with the goals, policies and comprehensive land use plan of the City of Gahanna, including any corridor plans, or subarea plans.

The proposed rezoning to MR-1 is not consistent with the recommendations of the Land Use Plan, however, these properties have historically been used for residential. Additionally, the shallow depth of the properties makes it extremely difficult to develop with non-residential uses. The properties do not have enough depth to allow for setbacks, parking, and other infrastructure commercial developments require.



- 2. Compatibility of the site's physical, geological, hydrological, and other environmental features with the potential uses allowed in the proposed zoning district.
- 3. Evidence the applicant cannot receive a reasonable return in investment through developing the property with one of the uses permitted under the current zoning.
 - Staff has fielded many calls over the years about developing the property with non-residential uses. In all instances, the inquiries never materialized as the property was deemed unsuitable for non-residential uses.
- 4. Availability of sites elsewhere in the City that are already zoned for the proposed use.
 - Staff is not aware of many, if any, properties that are zoned MR-1 and available for development. The Land Use Plan identified that less than 6% of all residential properties are two family (MR-1) properties.
- 5. The compatibility of all the potential uses allowed in the proposed zoning district with the surrounding uses and zoning in terms of land suitability, impacts on the environment, density, nature of use, traffic impacts, aesthetics, infrastructure, and potential influence in the value of existing abutting lands or approved developments.
 - Residential uses typically have a far less of an environmental impact than commercial properties. They typically generate less traffic, less run-off, etc. This is of paramount importance in this case as some of the adjacent properties are owned by the City and within the Central Park Reserve. Uses and activities are highly restricted in the reserve. Having adjacent uses, such as residential, that are less impactful than commercial, will help preserve and maintain the reserve.
- 6. The capacity of City infrastructure and services to accommodate the uses permitted in the requested district without compromising the "health, safety, and welfare" of its citizens.
- 7. The apparent demand for the type of uses permitted in the requested zoning district in the City in relation to the amount of land in the City currently zoned to accommodate the demand.
 - The majority of inquiries that staff receives for development opportunities are for residential. These inquiries typically don't result in a development application as the City has few opportunities for development. It is staff's opinion that demand is extremely high for residential and the availability of land is very limited.

Conditional Use

A conditional use application has been filed requesting the ability to build single family. MR-1 permits single family under the parameters of R-4 residential.

• Chapter 1147.04(a)(1) – Detached single family permissible

Requests for a conditional use shall be approved if the following four conditions are met:



- 1. The proposed use is a conditional use of the zoning district and the applicable development standards established in this zoning ordinance are met.
- 2. The proposed development is in accord with the appropriate plans for the area.
- 3. The proposed development will not have undesirable effects on the surrounding area.
- 4. The proposed development will be in keeping with the existing land use character and physical development potential of the area.

Variance

The applicant has requested the following variances.

- Chapter 1147.08(a) Front yard setback
 - MR-1 requires a 30' front yard setback. The existing home is setback approximately 27'.
 - Staff does not object to the variance. This is an existing condition. The rezoning does not create or increase a non-conformity.
- Chapter 1147.08(c) Side yard setback
 - MR-1 requires a 10' side yard setback. The existing garage is within 1' off the west property line.
 - Staff does not object to this variance as the residential garage is an existing condition. All zoning classifications require a side yard setback greater than 1'. The rezoning does not create or increase a non-conformity. The auditor's website indicates the structures are approximately 100 years old. These structures were built long before the zoning code and would therefore be considered legal non-conforming.
- Chapter 1169.05(a) Conditional use permit
 - Applicant seeks three years to commence single family.
 - Staff does not object to the variance. The code only permits one year from conditional use approval to issue a zoning certificate (zoning approval of building permits). Staff does not see any negatives with granting two additional years.

Planning Commission shall not grant a variance unless it finds that all of the following conditions apply:

- a) There are special circumstances or conditions applying to the land, building or use referred to in the application.
- b) The granting of the variance is necessary for the preservation and enjoyment of substantial property rights.
- c) The granting of the application will not materially affect adversely the health or safety of persons residing or working in the neighborhood of the proposed use and will not be materially detrimental to the public welfare or injurious to property or improvements in such neighborhood.

Recommendation

Staff has received a handful of calls about the property over the last several years. These inquiries were regarding commercial development. In each instance, the property wasn't seriously considered for this



type of development as the property isn't deep enough to accommodate setbacks, buildings, parking, and the other necessary infrastructure required of commercial development.

The property is less than 200' in depth and the property slopes away from Taylor Rd towards the Central Park Reserve. This means that only a portion of the property is developable as the slope is too severe to feasibly be developed. Staff walked this property and confirmed the severity of the slope. Staff believes that the slope prevents the property from being developed with any commercial activity.

It should be noted that the land use plan takes a broad-brush approach at assigning future land use designations. The land use plan does not examine individual properties. If it did, it is staff's opinion that the land use plan would have recognized the shallow nature of the property and the environmental constraints and would have designated the property as low or medium density residential.

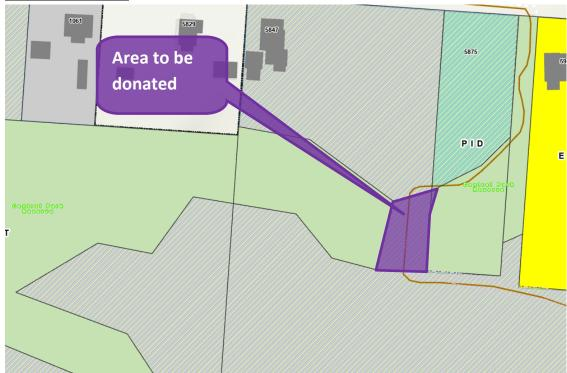
The land use plan also identifies the need for additional housing opportunities. 90% of all residential in Gahanna was built prior to the year 2000. The amount of housing built since 2000 is significantly lower than that of Franklin County. Gahanna desperately needs new housing opportunities. While this project is modest in size, approval would help further the goals of the land use plan.

Staff recommends approval of the applications.









Respectfully Submitted By: Michael Blackford, AICP Director of Planning