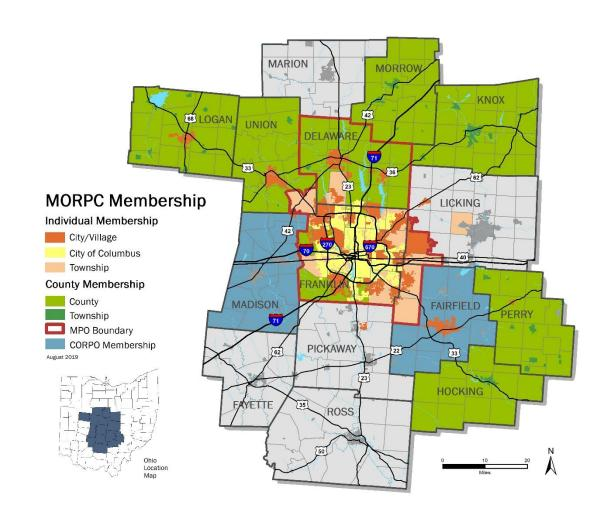




# WHO IS MORPC?



- Transportation & Infrastructure Development
- Planning & Sustainability
- Data & Mapping
- Residential Services
- Government Affairs
- Communications & Engagement



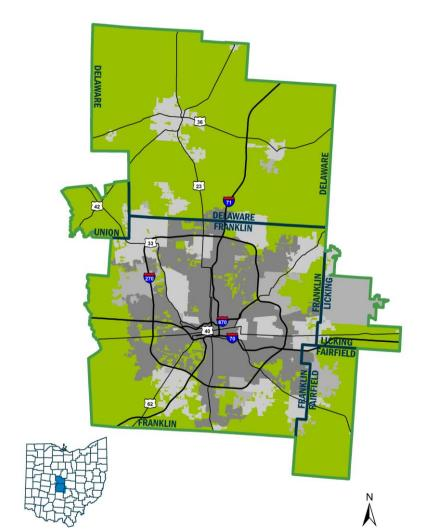


# WHAT IS THE METROPOLITAN TRANSPORTATION PLAN (MTP)?

- Identifies regional transportation strategies and projects
- Long-range (20+ years)
- Fiscally constrained
- Formal document submitted to ODOT and USDOT every 4 years



# METROPOLITAN PLANNING AREA



The Metropolitan Transportation
Plan includes only communities
within the official MPO boundary.



## WHY IS IT IMPORTANT?

- Central Ohio is growing
  - Demographics are changing
  - Preferences are changing
  - Demands on the transportation system are changing
- Transportation projects must be on MTP to be eligible for federal funding



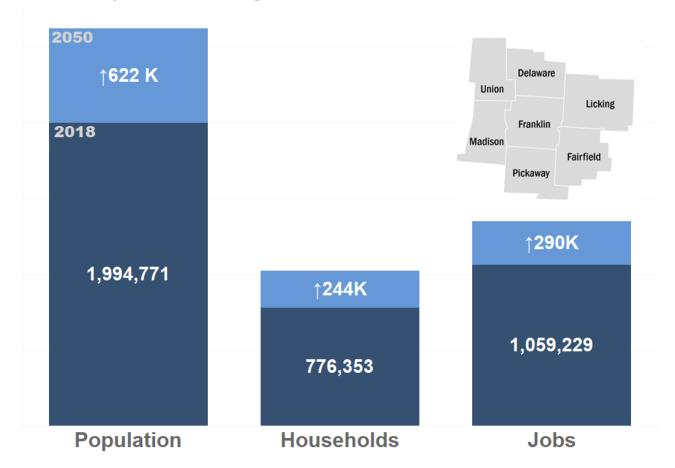




# POPULATION & EMPLOYMENT FORECASTS

#### **Projected Growth**

7-County Central Ohio Region







# PREFERENCES ARE CHANGING

We want options.











**More Mobility** 



**Green Space** 





## **REGIONAL GOALS**

REDUCE PER CAPITA ENERGY
CONSUMPTION AND PROMOTE
ALTERNATIVE FUEL RESOURCES
TO INCREASE AFFORDABILITY
AND RESILIENCE OF REGIONAL
ENERGY SUPPLIES



PROTECT NATURAL
RESOURCES AND MITIGATE
INFRASTRUCTURE
VULNERABILITIES TO MAINTAIN
A HEALTHY ECOSYSTEM AND
COMMUNITY



POSITION CENTRAL OHIO TO ATTRACT AND RETAIN ECONOMIC OPPORTUNITY TO PROSPER AS A REGION AND COMPETE GLOBALLY



CREATE SUSTAINABLE NEIGHBORHOODS TO IMPROVE RESIDENTS' QUALITY OF LIFE



INCREASE REGIONAL
COLLABORATION AND EMPLOY
INNOVATIVE TRANSPORTATION
SOLUTIONS TO MAXIMIZE THE
RETURN ON PUBLIC
EXPENDITURES

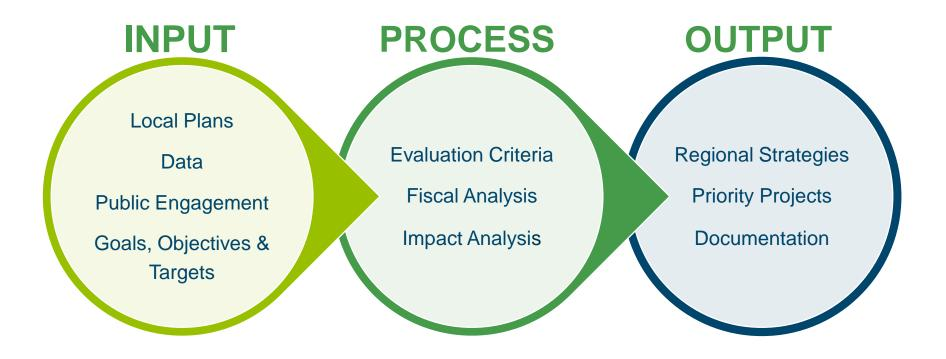


USE PUBLIC INVESTMENTS TO BENEFIT THE HEALTH, SAFETY, AND WELFARE OF PEOPLE







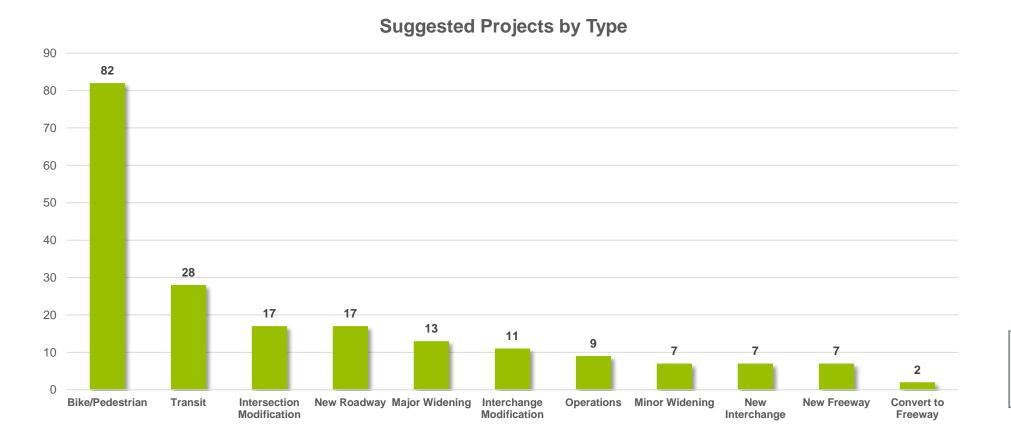






# STRATEGY & PROJECT IDENTIFICATION

Most suggested project type: Stand-alone Bike & Pedestrian





## REGIONAL STRATEGIES

- System Management
  - Physical Preservation
  - Operations
  - Safety & Security
  - Demand Management
- System Development
  - Bike & Pedestrian Infrastructure
  - Transit Infrastructure
  - Freight Rail Infrastructure
  - Multimodal Infrastructure Connections
  - Roadway Infrastructure



## **MTP WEBMAP**

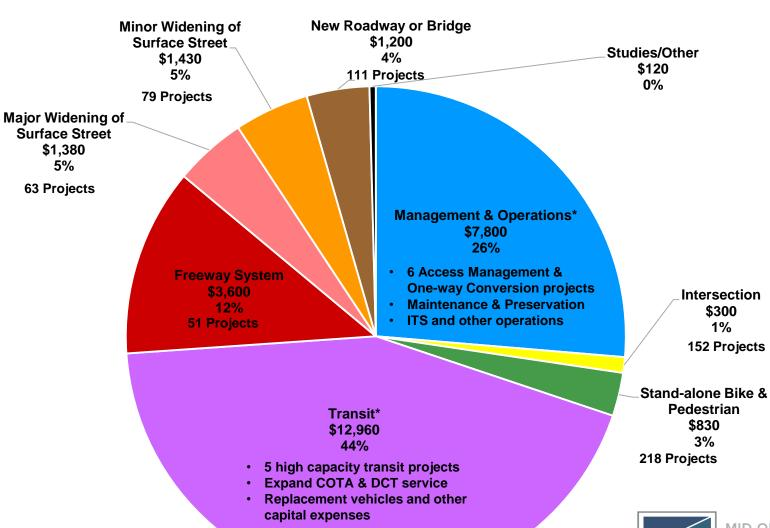
- Draft projects viewable on interactive webmap
  - Zoom
  - Pan
  - Click for project info
- www.morpc.org/mtp2050







# DRAFT FISCAL ANALYSIS



Total: \$29.6 billion





## **NEXT STEPS**

- December 2019 February 2020
  - Community presentations
  - Draft document available in February
  - February 26, 2020 Public Open House at MORPC
- April 3, 2020 Public comment period closes
- May 2020 Plan Adoption

### WHAT ARE WE ASKING OF YOU?

- Review & Comment
  - Draft plan
  - Comment period ends April 3, 2020
- Contact
  - mtp@morpc.org
  - For hard copies or translated materials:
    - bschneck@morpc.org
    - 614-233-4130
- Information
  - www.morpc.org/mtp





## Thea Walsh, AICP

DIRECTOR, TRANSPORTATION & INFRASTRUCTURE DEVELOPMENT

TWALSH@morpc.org

P. 614.233.4160



#### MTP PROJECT LEAD:

## Maria Schaper, AICP

TRANSPORTATION PLANNING MANAGER

MSCHAPER@morpc.org

P. 614.233.4153

111 Liberty Street, Suite 100 Columbus, OH 43215

www.morpc.org