

#### ZONING DIVISION

200 S. Hamilton Road Gahanna, Ohio 43230 614-342-4025 zoning@gahanna.gov www.gahanna.gov

#### **ZONING/RE-ZONING APPLICATION**

PLEASE NOTE: This application is not to be considered complete until all documents are received and approved by the Planning & Zoning Administrator.

Project/Property Address or Location:			Project Name/Business Name (if applicable):					
488 E. Johnstown Rd., Gahanna OH 43230				Paulina Place				
Parcel ID	No.(s):	Current Zoning:		Total Acreage:				
025-001	930-00	SF-2		4.5 acres				
Proposed Use/Reason for Request: MR-1 rezoning pursuant to GCO Chapter Conditional Use granted pursuant to GCO §1147.04(a)(1) permitting detached family dwellings will permit the Property to be developed into a 15 lot single fam subdivision including the existing single family home currently situated on the Proposed use and reason for request is to develop the Property consistent with uses and generally in accordance with the Gahanna Land Use Plan for properti			ched single e family home the Property. The t with neighboring	Proposed Zoning:  MK-1- Residential District  MR-1  KAW 9-34-18				
APPLICA	NT Name (primary contact) -do <u>not</u>	use a business name:	Applicant Address:					
Loreto Canini			29 Keswick Drive	e, New Albany OH 43054				
Applicant E-mail:			Applicant Phone No	).:				
larry@caniniassociates.com			614-296-3872	-				
BUSINESS	Name (if applicable):							
Canini	& Associates							
ATTORNEY/AGENT Name:			Attorney/Agent Address:					
David V	V. Fisher, Kephart Fisher LLC			treet, Columbus OH 43215				
Attorney/	Agent E-Mail:		Attorney/Agent Phone No.:					
davidfis	her@kephartfisher.com		614-469-1882					
ADDITIO Name(s):	NAL CONTACTS (please list all app	licable contacts)	Contact Information	ı (phone no./email):				
Contracto	r		Jim Ohlin - 330-283-7795					
Develope	r Romanelli and Hughes Build	ing Company	johlin@rh-homes.com					
Architect								
PROPERT	TY OWNER Name: (if different from A	Applicant)	Property Owner Contact Information (phone no./email):					
Jason	L. Stevens & Kristin M. Steve	ns	cell: 614-313-9446 email: jlselink@gmail.com					
I certify t the proje approva	hat the information on this ap ct as described, if approved, l.	plication is complet will be completed	e and accurate to in accordance wit	the best of my knowledge, and that h the conditions and terms of that  Date: August 28, 2018  www.gahanna.gov				
(NTERNAL USE	Zoning File No. Z 2/2 - 02  PC Meeting Date:  PC File No	DATE:	ved: <u>KAW</u> 8-29-18	PAID: <u>\$75.00</u> DATE: <u>\$29-8</u> CHECK#: <u>CK#1924</u>				



#### ZONING DIVISION

200 S. Hamilton Road Gahanna, Ohio 43230 614-342-4025 zoning@gahanna.gov www.gahanna.gov

#### **ZONING/RE-ZONING APPLICATION – SUBMISSION REQUIREMENTS**

PLEASE NOTE: This application is not to be considered complete until all documents received and approved by the Planning & Zoning Administrator.

STAFF	APPLI	CANT	STAF	FUSE
USE TO BE COMPLETED/SUBMITTED BY THE APPLICANT:	YES	N/A	YES	N/A
Have you gone through the Area Commission process?     Area Commission Meeting date held: August 2, 2018	V			
Review Gahanna Code Section 1133 & 1152 for Limited Overlay & ROD Applicants (visit www.municode.com)	V			
3. Pre-application conference with staff	V			計算
4. Area map identifying the subject property in relation to surrounding properties.	V			
5. Survey of property certified by registered surveyor (11"x17" copy)	V			
6. Legal description of property certified by registered surveyor (11"x17" copy)	V			
7. List of contiguous & directly across the street from property owners mailing address	V			
8. Two (2) sets of pre-printed mailing labels for all contiguous & directly across the street from property owners.	V			
9. Limitation Text (Limited Overlay or ROD zoning applicants only)		V		
10. Elevation Drawings (Limited Overlay or ROD zoning applicants only)		V	· 音·斯·默	
11. Traffic Impact Study (labeled as such) - if any use permitted in the requested zoning district could generate 100+ peak hour directional trips, or 1,000+ vehicle trips/day; the traffic study should contrast the daily peak hour trip generation rates for representative use in the requested zoning district.		V		
12. Conceptual plan (labeled as such) - demonstrating that the site could be developed with representative uses permitted in the requested zoning district meeting requirements for setbacks, wetland buffers, access spacing, any requested service drives and other site design factors.	V			
13. Site analysis plan (labeled as such) - illustrating existing conditions on the site and adjacent properties such as soil conditions; drainage patterns; views; existing buildings; any sight distance limitations; and relationship to other developed sites and access points in the vicinity of the property.	V			
14. Environmental assessment (labeled as such) - describing site features & anticipated impacts created by the host of uses permitted in the requested zoning district.	V			
15. Written statement on a separate sheet responding to the six (6) elements listed in Zoning Code Section 1133.03(b). – the City's Land Use Plans can be found at www.gahanna.gov under the Planning & Development Department	V			
16. Application fee (in accordance with the Building & Zoning Fee Schedule)	V			
17. Application & all supporting documents submitted in digital format	V		Estate 1	
18. Application & all supporting documents submitted in hardcopy format	V			
19. Zoning Sign posted on property in accordance with Zoning Code Section  1133.02 no less than 2 weeks prior to the public hearing date. Sign shall be consistent with diagram shown in 1133.02 – the City Logo is available online by visiting www.gahanna.gov under the Zoning Division	V			6
20. Authorization Consent Form Complete & Notarized (see page 3)	V			

THIS FORM IS AVAILABLE TO BE SUBMITTED ONLINE: www.gahanna.gov

#### APPLICATION ACCEPTANCE

This application has been reviewed and is considered complete and is hereby accepted by the Zoning Division of the City of Gahanna Planning Commission for consideration.

Planning & Zoning Administrator Signature:

Date: 9/18/18

(Desynce)

INTERNAL USE



#### ZONING DIVISION

200 S. Hamilton Road Gahanna, Ohio 43230 614-342-4025 zoning@gahanna.gov www.gahanna.gov

#### **AUTHORIZATION CONSENT FORM**

(must sign in the presence of a notary)

If you are filling out more than one application for the same project & address, you may submit a copy of this form with additional applications.

<b>AUTHORIZATION FOR OWNER'S APPLICANT OR REPRESENTATIVE(S)</b> If the applicant is not the property owner, this section must be completed & notarized.
I, Jason L. Stevens and Kristin M. Stevens_, the owner or authorized owner's representative of the subject property listed on
this application, hereby authorize Loreto Canini and David W. Fisher to act as my applicant or representative(s) in all
matters pertaining to the processing and approval of this application, including modifying the project. I agree to be bound by all terms
and agreements made by the designated representative.
Property Owner Signature:
AUTHORIZATION TO VISIT THE PROPERTY
I, Jason L. Stevens and Kristin M. Stevense owner or authorized owner's representative of the subject property listed on this
application, hereby authorize City representatives to visit, photograph and post notice (if applicable) on the property as described in
this application.
Property Owner Signature: Date: August 28, 2018
Subscribed and sworn to before me on this 28th day of August
State of Ohio  County of Franklin  David W. Fisher Attorney At Law Notary Public, State of Ohio My commission has no expiration de
Notary Public Signature:Sec. 147.03 R.C.
*** *** *** *** *** *** *** *** *** **
AGREEMENT TO COMPLY AS APPROVED
I, Loreto Canini, the applicant of the subject property listed on this application, hereby agree that the
project will be completed as approved and any proposed changes to the approved plans shall be submitted for review and approval
to the Zoning Division staff.
Applicant Signature:
mninimm.
Subscribed and sworn to before me on this 28th day of August
David W. Listici
State of Network Public State of Ohio
My commission has no expiration of Sec. 147.03 R.C.
Notary Public Signature:
With O Finding

#### **ENVIRONMENTAL ASSESSMENT**

This Environmental Assessment is provided in connection with a Rezoning Application dated August 28, 2018 for Franklin County Permanent Parcel # 025-001930-00 located at 488 E. Johnstown Road, Gahanna, Ohio (the "Property"), as required by the Submission Requirements, Item 14, of the Rezoning Application.

The Property is located on the south side of E. Johnstown Road, west of Larry Lane. The Property consists of approximately 4.5 acres with an existing home along the E. Johnstown Road frontage and an outbuilding and is otherwise undeveloped and consists primarily of an open field. The Property is an oblong shaped parcel running north to south between single family residential subdivisions on either side and to the rear, except for large lots with homes on either side of the Property along E. Johnstown Road.

The Property is generally flat open field except along the southernmost portion of the site which has some slope along the eastern and western boundaries, and consists of soil types consistent with adjacent developed areas. The anticipated development of the Property will include:

- Installation of a 24' wide private street to serve as access to E. Johnstown Road for all dwelling units located on the Property, including the existing home;
- Removal of existing driveway to E. Johnstown Road serving the existing home located on the Property;
- Installation of curb and gutter along the private street;
- Storm water management in accordance with best engineering practices and required governmental approvals, with all storm water managed on site such that there will be no increase in storm water runoff to adjacent properties and in all likelihood, improvement of storm water runoff to adjacent properties;
- Subdivision of the Property into 15 single family home lots;
- Retention and renovation of the existing dwelling unit and the development and construction by Romanelli and Hughes Building Company ("R&H") of 14 new single family homes constructed as patio homes designed to appeal to empty nesters;
- Site balancing, removal and stockpiling of topsoil and minor (if any) cut and fill activities along the southern boundary of the Property to permit walkouts for the patio homes situated in that area, but it is not anticipated that any of the foregoing will be significant or adversely impact adjacent properties;
- A significant open space (approx. 13,000 sf) along the eastern boundary of the development, adjacent to Valerio Heights No. 3 Subdivision.

The Property as developed will have limited impact on adjacent properties and the City as a whole due to the limited size of the development, the fact that it will generate very little traffic and the fact that patio homes as proposed are designed, marketed and sold primarily to empty nesters with few if any school age children and who travel for the most part at times other than high traffic times of the day because they are able to do so.

The proposed development of the Property is in keep with the standards, goals and objectives of the City of Gahanna Land Use Plan (see "Objectives and Supporting Principles-Section 1. Residential" located at pages 10-11 of Land Use Plan) for the following reasons:

- This geographic area of the City is designated for continued residential occupancy and development;
- At a density of 3.334 units/acre, the proposed development is in keeping with recommended gross densities of 3-5 dwelling units per acre;
- The proposed development is in keeping with the objectives and supporting principles of the Land Use Plan by promoting residential development that provides quiet and privacy; that is safe, convenient, and attractive; that preserves the City's distinctive natural environment; that ensures stable property values and that is complemented by a full range of public services;
- The proposed development will permit a rate of residential growth that does not exceed the ability of the City to provide adequate services, so as to avoid undue congestion or undesirable conditions brought on by development that is too dense or that occurs too rapidly;
- The proposed development will assure adequate living space for all citizens by providing lots of adequate size while taking into account existing development patterns and demands for public services;
- The proposed development will provide a variety of dwelling unit types throughout the community;
- The proposed development will provide a sound framework for neighborhoods by preventing them from being bisected by major traffic ways or isolated from necessary community services;
- The proposed development will maintain the integrity of neighborhoods by locating inconsistent land uses outside neighborhoods rather than in the interior;
- The proposed development will avoid the creation of isolated pockets of residential development that are too small to serve with the full complement of public services and/or that create unplanned demands upon existing public investments.;
- The proposed development will provide needed facilities, including reasonable access to services, health, education, recreation, and police and fire protection;
- The proposed development will ensure thoroughfares and utilities (water, sewage and storm drainage) are adequate;
- The proposed development will assure traffic safety through the design of street systems that discourage through traffic in residential neighborhoods and by severely limiting uses that generate non-residential traffic;
- The proposed development will encourage development of neighborhoods that are attractive through the careful preservation of existing topography, trees, and other natural attributes; and the promotion of other measures aimed at maintaining an aesthetically desirable environment;

- The proposed development will provide bicycle and pedestrian accessibility throughout and will encourage safe and efficient connections to the non-auto circulation system;
- The proposed development will reduce automobile orientation by requiring paths between developments and encouraging use of other pedestrian/bikeway linkages within and between developments; and
- The proposed development will recognize that owner-occupied housing produces the best incentive for property maintenance in accordance with community standards.

While the Land Use Plan suggests that the Property be designated as Parks/Recreation Area, such a use is not feasible or appropriate given the small size of the Property, its private ownership and its lack of access or connectivity.

#### GCO §1133.03(b) STATEMENT

This GCO §1133.03(b) Statement is provided in connection with a Rezoning Application dated August 28, 2018 for Franklin County Permanent Parcel # 025-001930-00 located at 488 E. Johnstown Road, Gahanna, Ohio (the "Property"), as required by the Submission Requirements, Item 15, of the Rezoning Application.

#### GCO §1133.03(b) ELEMENTS AND APPLICANT RESPONSES:

**ELEMENT 1** – Consistency with the goals, policies and comprehensive land use plan of the City of Gahanna, including any corridor plans, or subarea plans.

Applicant Response: As further provided and detailed in the Environmental Assessment accompanying the Application, the proposed rezoning and development of the Property is in keeping with the standards, goals and objectives of the City of Gahanna Land Use Plan by being in an area of the City designated for residential occupancy and development, having a density consistent with the Land Use Plan and promoting residential development that provides quiet and privacy; that is safe, convenient and attractive; that preserves the City's distinctive natural environment; that ensures stable property values and the is complemented by a full range of public services. While the Land Use Plan suggests that the Property be designated as Parks/Recreation Area, such a use is not feasible or appropriate given the small size of the Property, its private ownership and its lack of access or connectivity.

**ELEMENT 2** – Compatibility of the site's physical, geological, hydrological, and other environmental features with the potential uses allowed in the proposed zoning district.

**Applicant Response**: Development of the Property as proposed will not have any adverse physical, geological, hydrological or other environmental impacts to the Property, adjacent lands or the City at large. Development of the Property will be in keeping with sound engineering and development practices that will result in best practices for storm water management and site development.

**ELEMENT 3** – Availability of sites elsewhere in the City that are already zoned for the proposed use.

**Applicant Response**: While there are no doubt other areas within the City zoned or available to be rezoned for a comparable use, the Property is ideally situated for the proposed use and is in a highly desirable area of the City for such development.

**ELEMENT 4** – The compatibility of all the potential uses allowed in the proposed zoning district with the surrounding uses and zoning in terms of land suitability, impacts on the environment, density, nature of use, traffic impacts, aesthetics, infrastructure, and potential influence (a five percent or more material reduction) in the value of existing abutting lands or approved developments.

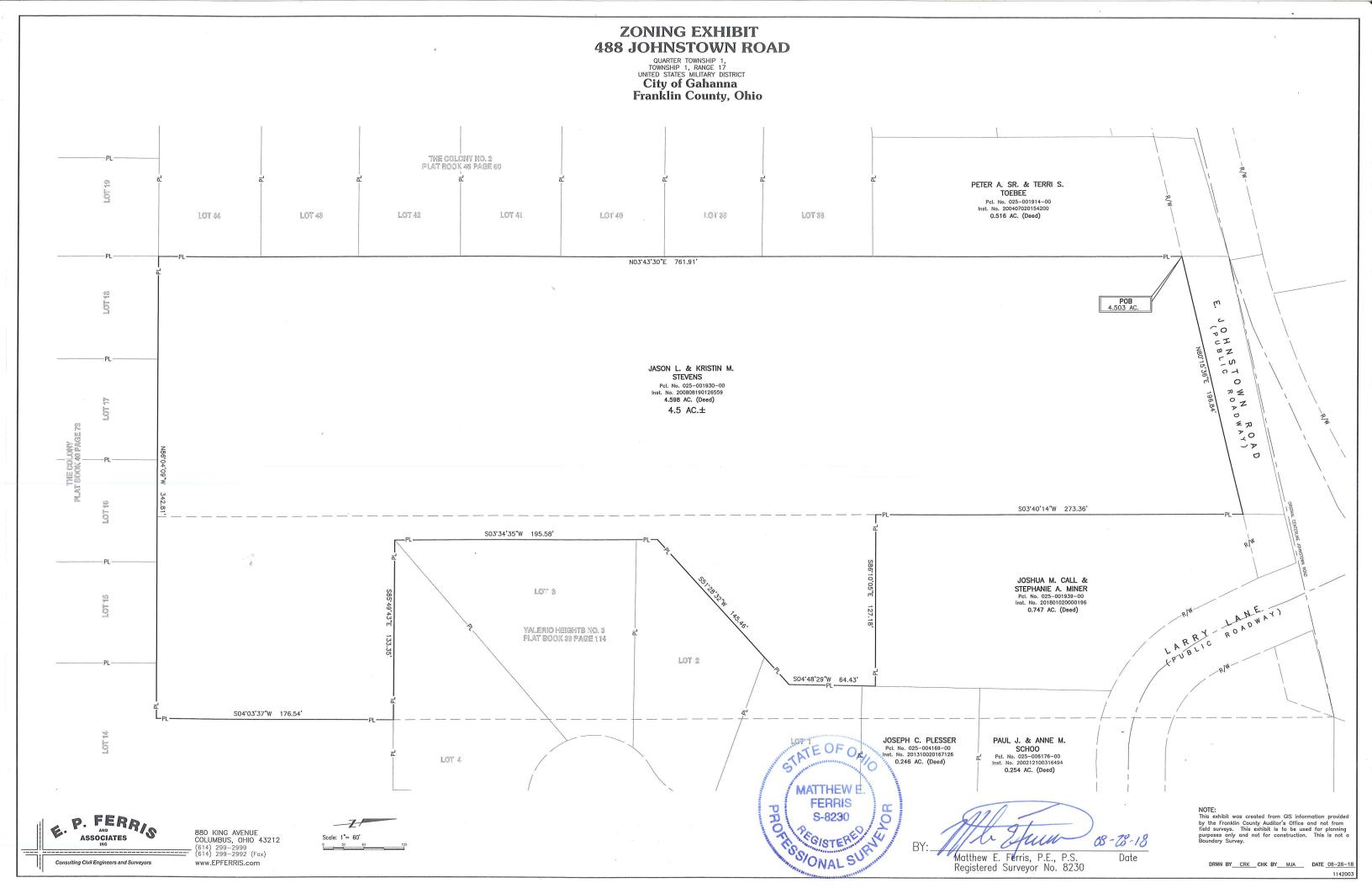
Applicant Response: The proposed development will be compatible with surrounding uses and zoning because it will continue residential zoning in this area, will have no adverse impact on the environment, is at a density permitted under the Land Use Plan and not materially more dense than adjacent or nearby neighborhoods, will have limited impact on traffic, will have no negative effect on infrastructure, and will be developed with high quality housing stock by a preeminent Central Ohio builder, Romanelli and Hughes Building Company, all of which will result in no adverse impact on adjacent neighborhoods and in fact will enhance property values and sustainability of such neighborhoods.

**ELEMENT 5** – The capacity of City infrastructure and services to accommodate the uses permitted in the requested district without compromising the "health, safety, and welfare" of its citizens.

**Applicant Response**: Given the small size and limited nature of the proposed development, it will have no material impact on the City's infrastructure and services and will promote the health, safety and welfare of the City and its residents by providing high quality housing stock by a preeminent Central Ohio builder in a highly desirable area of the City, while catering primarily to empty nesters who will have minor impact on schools and traffic.

**ELEMENT 6** – The apparent demand for the types of uses permitted in the requested zoning district in the City in relation to the amount of land in the City currently zoned to accommodate the demand.

**Applicant Response**: While there are other areas of the City currently zoned to permit housing stock similar to that being proposed, the demand for patio homes catering to empty nesters is a very vibrant segment of the housing market throughout Central Ohio and beyond. The type of housing being proposed allows current residents of the City to remain in the City after raising their families and desiring to downsize and will also attract new residents to the City due to its reputation, services, amenities and close proximity to other Central Ohio attractions.



#### ZONING DESCRIPTION 4.5 +/- ACRES

Situated in the State of Ohio, County of Franklin, City of Gahanna, being a part of Quarter Township 1, Township 1, Range 17 of the United States Military District, and being all of that 4.503 acre tract as conveyed to Jason L. and Kristen M. Stevens in Instrument Number 200808190126559, all records being of the Recorder's Office, Franklin County, Ohio and being more particularly bounded and described as follows:

**BEGINNING** at the northwesterly corner of said 4.503 acre tract, also being the northeasterly corner of a 0.516 acre tract conveyed to Peter A. Sr. and Terri S. Toebee in Instrument Number 200407020154200, and being in the southerly right of way line of East Johnstown Road (60');

Thence along the northerly line of said 4.503 acre tract and the southerly right of way line of said East Johnstown Road, North 80° 15' 36" East, 196.84 feet to a point in the northeasterly corner of said 4.503 acre tract, also being the northwesterly corner of a 0.747 acre tract as conveyed to Joshua M. Call and Stephanie A. Miner in Instrument Number 201801020000196;

Thence along an easterly line of said 4.503 acre tract and the westerly line of said 0.747 acre tract, South 03° 40' 14" West, 273.36 feet to a point on the southwesterly corner of said 0.747 acre tract;

Thence along a northerly line of said 4.503 acre tract and the southerly line of said 0.747 acre tract, South 86° 10' 05" East, 127.18 feet to a point on the southeasterly corner of said 0.747 acre tract, also being on the westerly property line of a 0.246 acre tract as conveyed to Joseph C. Plesser in Instrument Number 201310020167126;

Thence along an easterly line of said 4.503 acre tract, the westerly line of said 0.246 acre tract, and the westerly line of Lot 1 of Valerio Heights No. 3 subdivision, delineated in Plat Book 39 Page 114, South 04° 48' 29" West, 64.43 feet to a point;

Thence along an easterly line of said 4.503 acre tract, the westerly line of said Lot 1, and the westerly line of Lot 2 of said Valerio Heights No. 3 subdivision, South 51° 28' 32" West, 145.46 feet to a point;

Thence along an easterly line of said 4.503 acre tract, the westerly line of said Lot 2, and the westerly line of Lot 3 of said Valerio Heights No. 3 subdivision, South 03° 34' 35" West, 195.58 feet to a point on the southwest corner of said Lot 3;

Thence along the property line of said 4.503 acre tract and the southerly line of Lot 4 of said Valerio Heights No. 3 subdivision, South 85° 49' 43" East, 133.35 feet to a point on the northwesterly corner of Lot 14 of The Colony subdivision, delineated in Plat Book 40 Page 73;

Thence along an easterly line of said 4.503 acre tract and a westerly line of said Lot 14, South 04° 03' 37" West, 176.54 feet to a point on the southeasterly corner of said 4.503 acre tract;

Thence along the southerly line of said 4.503 acre tract and a northerly line of Lots 14-18 of said The Colony subdivision, North 86° 04' 09" West, 342.81 feet to a point on the southwesterly corner of said 4.503 acre tract, also being on the northwesterly corner of said Lot 18, also being the northeasterly corner of Lot 19 of said The Colony subdivision;

Thence along the westerly line of said 4.503 acre tract, the easterly line of Lots 38-44 of The Colony No. 2 subdivision delineated in Plat Book 45 Page 50, and the easterly line of said 0.516 acre tract, North 03° 43' 30" East, 761.91 feet to the **POINT OF BEGINNING**, containing 4.5 acres, more or less.

This description is based on records obtained by E.P. Ferris and Associates in 2018 and is intended to be used for zoning purposes only.

Matthew E. Ferris, P.E., P.S.

Registered Surveyor No. 8230

Date

08-28-18

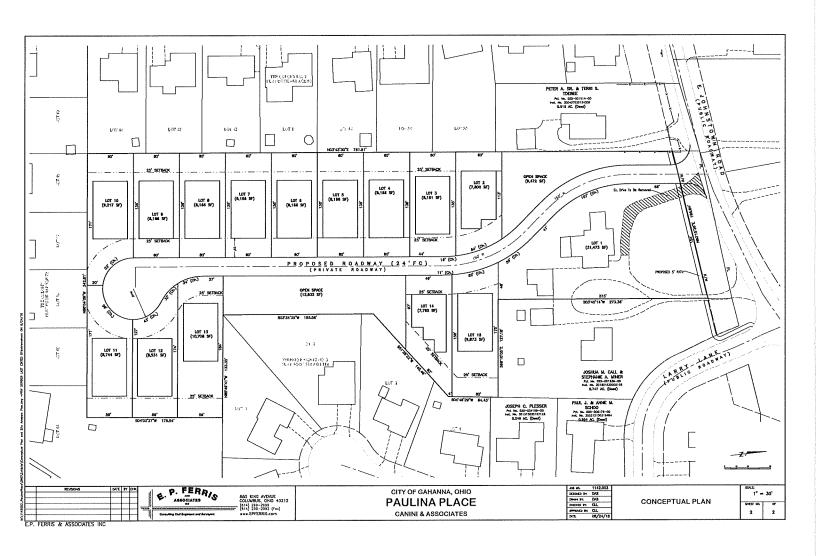
4.5 +/- Acres Page **1** of **1**  STATE OF OHIO

# LIST OF CONTIGUOUS AND DIRECTLY ACROSS THE STREET PROPERTY OWNERS AND MAILING ADDRESSES

- Glenn R. & D. Arlene Miller TR 489 E. Johnstown Rd. Gahanna, OH 43230
- Daniel A. & Darlene E. Watts 493 E. Johnstown Rd. Gahanna, OH 43230
- 3. Sherri L. Landrum & David R. Draghi 519 E. Johnstown Rd. Gahanna, OH 43230
- 4. Joshua M. Call & Stephanie A. Miner 492 Johnstown Rd. Gahanna, OH 43230
- 5. Joseph C. Plesser 461 Anthony Ct. Gahanna, OH 43230
- 6. Virginia E. & Thoedore W. JR MCCann 451 Anthony Ct. Gahanna, OH 43230
- 7. George R. & Melissa A. Brant 443 Anthony Ct. Gahanna, OH 43230
- 8. Richard J. & Heather D. Oder 6601 Cooper Meadows Rd. Westerville, OH 43081
- 9. Russell W. Strope 431 Anthony Ct. Gahanna, OH 43230

- Michael C. & Denise A. Helbig
   Colony Ct.
   Gahanna, OH 43230
- 11. Callie M. McInturf 252 Colony Ct. Gahanna, OH 43230
- 12. John A. & Ann P. Melaragno 244 Colony Ct. Gahanna, OH 43230
- 13. Nikki K. Johnson 236 Colony Ct. Gahanna, OH 43230
- 14. Ronald & Jeanette Deacon228 Colony Ct.Gahanna, OH 43230
- 15. Sandora S. Martin 220 Colony Ct. Gahanna, OH 43230
- 16. James W. & Susan W. Bugenstein408 Colony Pl.Gahanna, OH 43230
- 17. Travis & Danae Sperk 416 Colony Pl. Gahanna, OH 43230
- Burton L JR & Patricia Wilson
   Hackberry Rd.
   Irving TX 75063-0156
- 19. David R. & Cathy J. Crowder 432 Colony Pl. Gahanna, OH 43230
- 20. Stanley S. & Susan R. Copeland440 Colony Pl.Gahanna, OH 43230

- 21. Darren W. Lynda S. Lucas 446 Colony Pl. Gahanna, OH 43230
- 22. Terry B. & Holly A. Sandridge 454 Colony Pl. Gahanna, OH 43230-2134
- 23. Peter A. SR & Terri S. Toebbe 484 E. Johnstown Rd. Gahanna, OH 43230







September 10, 2018

Larry Canini & Associates LLC P.O. Box 887 New Albany, OH 43054

RE: Project 488 E Johnstown Rd Rezoning Application

Dear Larry Canini & Associates LLC:

The following comments were generated from the review of the submitted plans and documents for the referenced project. For the next submittal, please provide a disposition of comments, revised plans, and/or other information as requested for further review. The disposition of comments needs to include both the original comment and the appropriate response. If desired, these comments can be emailed. Re-submitted plans that do not include the disposition of comments document will not be reviewed and will be returned to you.

#### **Building**

1. No comments.

#### **Parks**

2. No Comment

#### **Public Safety**

3. No comments or concerns from the police department

#### **Soil & Water Conservation District**

4. No Comment Received.

#### **Community Development**

5. The application package appears to be complete. Staff will prepare a staff report that addresses elements of consistency with land use plans, compatibility, etc.

Page 2 of 2 September 10, 2018

Re: Project 488 E Johnstown Rd 488 E Johnstown Rd

**Fire District** 

6. The roadway for the development is of adequate width. Fire apparatus roadways for private developments are required to be 20 feet in width and the roadway in Paulina Place is 24 feet wide.

There were no hydrants displayed on the plans, but there appears to be a public hydrant within approximately 20 feet of the private roadway. Below are the fire hydrant requirements for private developments according to the fire code.

507.5 Fire hydrant issues systems. Fire hydrant systems shall comply with paragraphs (G)(5)(a)(507.5.1) to (G)(5)(f)(507.5.6) of this rule.

(a) 507.5.1 Where required. Where a portion of the facility or building hereafter constructed or moved into or within the jurisdiction is more than 400 feet (122 m) from a hydrant on a fire apparatus access road, as measured by an approved route around the exterior of the facility or building, on-site fire hydrants and mains shall be provided where required by the fire code official.

**Exceptions:** 

- 1. For Group R-3 and Group U occupancies, the distance requirement shall be 600 feet (183 m).
- 2. For buildings equipped throughout with an approved automatic sprinkler system installed in accordance with paragraph (C)(3)(a)(i) (903.3.1.1) or (C)(3)(a)(ii)(903.3.1.2) of rule 1301:7-7-09 of the Administrative Code, the distance requirement shall be 600 feet (183 m).

Additional requirements and comments shall follow after plans are submitted and the review process starts

#### **Public Service & Engineering**

7. If fee lots are preferred, the project will need to be platted with public right-of-way.

If you have any comments or questions, please contact me at kelly.wicker@gahanna.gov or (614) 342-4025.

Sincerely,

Kelly Wicker Administrative Assistant



207 North Fourth Street Columbus, Ohio 43215 p: 614.469.1882 f: 614.469.1887

David W. Fisher, Esq.
davidfisher@kephartfisher.com

August 29, 2018

#### VIA HAND DELIVERY AND EMAIL (Sharefile)

Michael Blackford
Deputy Director
Planning and Development Department
City of Gahanna
200 S. Hamilton Road
Gahanna, Ohio 43230

Re: Paulina Place Subdivision Rezoning 488 E. Johnstown Road, Gahanna, Ohio

#### Dear Michael:

In connection with the requested rezoning for the Paulina Place Subdivision to be located at 488 E. Johnstown Road, Gahanna, Ohio ("Property"), attached are the following materials:

- 1. Three (3) checks payable to the City of Gahanna; one for \$575.00 for the Rezoning Application, one for \$150.000 for the Variance Application, and one for \$100.00 for the Conditional Use Application;
- 2. Fully executed Rezoning Application with attached executed and notarized Authorization Consent Form, Environmental Assessment and GCO §1133.03(b) Statement;
- 3. Fully executed Variance Application with attached executed and notarized Authorization Consent Form and Variance Application Required Statement of Reasons;
- 4. Fully executed Conditional Use Application with attached executed and notarized Authorization Consent Form and Conditional Use Application Required Statements;
- 5. Survey of the Property;
- 6. Legal Description of the Property;
- 7. List of contiguous and directly across the street from property owners and mailing addresses ("Adjacent Property Owners");
- 8. Six (6) sets (as requested) of pre-printed mailing labels for Adjacent Property Owners;
- 9. Conceptual Plan;
- 10. Site Analysis Plan;
- 11. Plot Plan (24x36) as required by Conditional Use Application (2 copies only included in our hand delivery to you);

- 12. Email correspondence between our project planner Chris Lescody at EP Ferris & Associates, Inc., and Robert S. Priestas, P.E. Director Department of Public Service and Engineering for the City of Gahanna, detailing Traffic Impact Study issues and resolution, it being our understanding that Mr. Priestas now has in his possession all required traffic information, subject to the requirement that the Applicant work with adjacent homeowner on any sight distance issues; and
- 13. A flashdrive containing this correspondence and all enclosed and referenced materials.

We trust that to the extent any of the foregoing material is required for more than one of the three submitted Applications, the materials provided will suffice for compliance with all Applications. If that is not the case, please advise immediately and we will arrange for additional materials to be provided.

Once you have reviewed the enclosed Applications and related materials and have accepted them for filing, please advise as to the date set for the public hearing on these Applications so that we may post the necessary signage on the Property.

We look forward to working with you on this matter. If at anytime you have questions or concerns, please feel free to contact me.

Very truly yours,

David W. Fisher

**DWF** 

C: Loreto Canini Jason and Kristen Stevens Jim Ohlin Vince Romanelli

#### David W. Fisher

From:

Robert Priestas < Robert Priestas@gahanna.gov >

Sent:

Thursday, June 14, 2018 8:12 AM

To:

Chris Lescody

Cc:

Loreto Canini; tstanhope@smartservices-inc.com

Subject:

RE: Paulina Place Traffic Access Study

#### Good Afternoon Chris,

I think that we can agree that the sight distance is a condition of the TIS approval.

With regards to the sight distance, since this could be an issue created by the proposed development, I think as good neighbors, it would be best for the developer to work with the homeowner to address any issues that could be present related to the sight distance. We are always willing to help, but this is a component of the development that should really be handled as part of the design and development of the project, which should include some coordination with adjacent property owners.

Let me know if you have any questions.

Thanks,

Rob

#### ROBERT S. PRIESTAS, P.E.

Director

Department of Public Service and Engineering



CITY OF GAHANNA 200 S. Hamilton Rd. Gahanna, Ohio 43230 614.342.4055 614.342.4155(fax) robert.priestas@gahanna.gov www.gahanna.gov











Twitter@CityOfGahanna

From: Chris Lescody [mailto:Clescody@epferris.com]

Sent: Wednesday, June 13, 2018 5:22 PM

To: Robert Priestas < Robert. Priestas@gahanna.gov>

Cc: Loreto Canini <a href="mailto:com">cc: Loreto Canini

Subject: RE: Paulina Place Traffic Access Study

Hi Rob,

I'm assuming there is no code violations at this time under current conditions.

The sight distance (vertical and horizontal) are stated to be met with a concern that the exiting vegetation may block sight lines to the west. In lieu of staking the sight distance at this time, can the TAS be approved with a condition that the sight line looking west be evaluated after the entry construction (prior to acceptance) for obstructions? We know the obstructions are within the public R/W; therefore, they would be a clear code violation. At that time, the City could remove or mandate the obstructions to be removed. Could we get your agreement that the City code enforcement would take action at that time?

I am concerned that we don't have the entry designed vertically and what would be staked is not the true asbuilt elevation...which the sight line would need to be reevaluated as an as-built condition anyway.

Thanks,

Christopher L. Lescody, PE
Vice President
E.P. Ferris & Associates, Inc.
880 King Ave
Columbus, Oh 43212
(614) 357-4086 m (614) 299-2999 ph (614) 299-2992 fax
www.epferris.com

From: Robert Priestas [mailto:Robert.Priestas@gahanna.gov]

**Sent:** Wednesday, June 13, 2018 8:33 AM **To:** Chris Lescody < Clescody@epferris.com >

Cc: Loreto Canini < <a href="mailto:larry@caniniassociates.com">"> tstanhope@smartservices-inc.com</a>

Subject: RE: Paulina Place Traffic Access Study

Good Morning Chris,

Our code enforcement folks have looked at it and have not identified any violations at this time. I think that the best course of action would be for the developer to stake the sight distance and verify whether or not obstructions actually exist.

Thanks,

Rob

#### ROBERT S. PRIESTAS, P.E.

Director

Department of Public Service and Engineering



CITY OF GAHANNA
200 S. Hamilton Rd.
Gahanna, Ohio 43230
614.342.4055
614.342.4155(fax)
robert.priestas@gahanna.gov
www.gahanna.gov



Twitter@CityOfGahanna

From: Chris Lescody [mailto:Clescody@epferris.com]

Sent: Wednesday, June 13, 2018 8:26 AM

To: Robert Priestas < Robert. Priestas@gahanna.gov>

Cc: Loreto Canini <a href="mailto:larry@caniniassociates.com">com</a>; tstanhope@smartservices-inc.com

Subject: FW: Paulina Place Traffic Access Study

Good morning Rob,

In looking through the TAS comments, Carpenter Marty has concerns with the existing vegetation blocking the sight lines. Based on our field survey, the property to the west of the project site has an existing fence, stone columns and a large amount of vegetation located within the R/W that is contributing to the blocked sight line.

We would like to request help from the City in getting the vegetation cleared (at a minimum) to reevaluate the sight lines.

Is this something the City can perform or mandate from the adjacent property owner?

Thanks,

Christopher L. Lescody, PE
Vice President
E.P. Ferris & Associates, Inc.
880 King Ave
Columbus, Oh 43212
(614) 357-4086 m (614) 299-2999 ph (614) 299-2992 fax
www.epferris.com

From: Todd Stanhope [mailto:tstanhope@smartservices-inc.com]

Sent: Wednesday, June 13, 2018 7:52 AM

To: Chris Lescody < Clescody@epferris.com >
Subject: FW: Paulina Place Traffic Access Study

From: Robert Priestas [mailto:Robert.Priestas@gahanna.gov]

Sent: Tuesday, June 12, 2018 4:51 PM

To: Todd Stanhope <tstanhope@smartservices-inc.com>

Subject: RE: Paulina Place Traffic Access Study

Good Afternoon Todd,

Please see attached in response to the traffic impact study.

Thanks,

Rob

### ROBERT S. PRIESTAS, P.E.

Director
Department of Public Service and Engineering

MAX G MAX

CITY OF GAHANNA
200 S. Hamilton Rd.
Gahanna, Ohio 43230
614.342.4055
614.342.4155(fax)
robert.priestas@gahanna.gov
www.gahanna.gov



From: Todd Stanhope [mailto:tstanhope@smartservices-inc.com]

**Sent:** Wednesday, May 16, 2018 7:16 PM

To: Robert Priestas < Robert. Priestas@gahanna.gov >

Cc: Loreto V Canini < <a href="mailto:lcanini@aol.com">!canini@aol.com</a>; Kathleen Krock <a href="mailto:kkrock@smartservices-inc.com">kkrock@smartservices-inc.com</a>

Subject: Paulina Place Traffic Access Study

Rob

Attached is the subject traffic study for your review. We can provide any hard copies you need so please let me know if you need hard copies at this point. Thank you.

#### Todd J. Stanhope, PE, PTOE

**Director of Traffic Engineering** 

#### Smart Services, Inc. (Columbus Office)

A DBE / EDGE Certified Business

1900 Crown Park Court, Suite E Columbus, Ohio 43235 Ph: 614-914-5543 www.SmartServices-Inc.com





#### PLANNING AND DEVELOPMENT STAFF REPORT

#### **Request Summary**

This is a request to rezone approximately 4.5 acres from Single Family (SF-2) to Two Family Residential (MR-1). There are two companion applications. One is a conditional use to allow for single family homes within an MR-1 zoning. Single family development within MR-1 must meet the parameters of the R-4 district. The developer prefers R-4 to SF-2 since the zoning allows for a smaller lot size. A third application is for a variance to allow for private streets and to not require the project to submit a Final Development Plan (FDP). If approved, the project will be required to file a preliminary then a final plat. The platting process approves the number of lots, lot size, lot layout, etc.

Below is a comparison of the existing and proposed zoning categories in regards to setbacks, building height, and lot area. This is not a complete comparison, it is meant to provide an indication of some of the similarities and differences between the two zonings.

#### **PROJECT DETAILS**

REZONING FROM SF-2 TO MR-1

**PROPERTY SIZE: 4.5 ACRES** 

**DENSITY: 3.3 UNITS/ACRE** 

STAFF RECOMMENDATION: REQUEST ALIGNS WITH PLAN RECOMMENDATIONS

Zone District	Single Family Residential (SF-2)	Two Family Residential (MR-1) with R-4 Residential District Standards for Single Family
Setbacks	Front yard = 40' Side yard = 10'	Front yard = 25' Side yard = 5'
	Rear yard = 25'	Rear yard = 25'
<b>Building Height</b>	32' and no more than 2 stories	25' and no more than 2 stories
Lot Area	15,000 square feet	7,200 square feet

15 lots are shown on the site plan, this includes the existing home. It is important to note that the site plan is not adopted with the rezoning. Future applications such as a final plat will be required that identifies the exact lot layout and size. The final plat requires a recommendation from Planning Commission and adoption by City Council.

#### **Land Use Plans**

The property is located within the Heartland Concept Plan which was adopted in 1999. The Plan recommends two land use designations for the property, residential and open space/parkland. The Plan



anticipated that open space would be acquired by the City as properties were available through sale or redevelopment opportunities.

The 2002 Land Use Plan designates the property parks and recreation. The objective of parks and recreation land use is to assure that the park system and community recreational facilities are planned, located, designed, and constructed to provide recreational opportunities. If the rezoning is approved, as part of the platting process, the property will be evaluated for the appropriateness for recreational opportunities. Onsite park space will be provided or fees in-lieu of onsite park space will be required. The City determines which option is preferable during review of the final plat.

While not adopted, the City is in the process of creating a new comprehensive land use plan. This plan would replace all existing plans when adopted. It designates the property as low density residential. Permitted uses include attached and detached single family homes at a density of 3-6 units per acre.

It should be noted that all three of the above mentioned plans are meant to guide growth and inform decision makers. They do not mandate a particular use, intensity, scale, etc.

#### **Area Commission**

The request was discussed at the August 2<sup>nd</sup> Area Commission meeting. Attached to the report is feedback from the area commission meeting. Please note that Area Commission feedback is non-binding.

#### Rezoning

Planning Commission shall consider the following elements, among other criteria, when deciding the proposed change:

1. Consistency with the goals, policies and comprehensive land use plan of the City of Gahanna, including any corridor plans, or subarea plans.

Applicable plans recommend a variety of uses, goals, and objectives for the property. The property appears to have been deemed appropriate for recreational uses in addition to residential uses because of how it is currently developed, one unit on 4.5 acres. And because it is centrally located in an area almost entirely developed with single family development. It is not typical to designate privately owned land as park and recreation.

The new land use plan, which has not yet adopted, designates the property as low density residential. The request is consistent with the recommendations of this plan as they are proposing single family lots at a density of 3.3 units per acre. The plan recommends 3-6 units per acre.

2. Compatibility of the site's physical, geological, hydrological, and other environmental features with the potential uses allowed in the proposed zoning district.



- 3. Evidence the applicant cannot receive a reasonable return in investment through developing the property with one of the uses permitted under the current zoning.
- 4. Availability of sites elsewhere in the City that are already zoned for the proposed use.
  - Staff is not aware of similarly sized and undeveloped parcels that are zoned MR-1. Many of the discussions staff has had with developers is on the availability of land appropriate to develop for residential uses. Typically these discussions result in the conclusion that Gahanna has little to no property suitable for development of a single family subdivision.
- 5. The compatibility of all the potential uses allowed in the proposed zoning district with the surrounding uses and zoning in terms of land suitability, impacts on the environment, density, nature of use, traffic impacts, aesthetics, infrastructure, and potential influence in the value of existing abutting lands or approved developments.
  - Staff is of the opinion that the rezoning is consistent and appropriate with surrounding uses. The request is for single family development at a density of 3.3 units per acre. The areas surrounding the project site, which are zoned Single Family (SF-3), are developed at a similar density ranging from 2.7-3.0 units per acre.
- 6. The capacity of City infrastructure and services to accommodate the uses permitted in the requested district without compromising the "health, safety, and welfare" of its citizens.
- 7. The apparent demand for the type of uses permitted in the requested zoning district in the City in relation to the amount of land in the City currently zoned to accommodate the demand.

Through conversations with various developers, analysis performed as part of the new land use plan, and data received through regional analysis such as Insight 2050, staff is aware that there is an extremely high demand for residential development. Demand appears to be highest for multifamily development such as apartments and for non-traditional large lot development such as condos and townhomes. The majority of residential zonings which allow single family development only permit the development on lots larger than a ¼ of an acre. These lot sizes, while still desirable by many, are not consistent with housing trends. This request would develop under the parameters of R-4 which allows for a smaller lot size than any other residential zone district. These lot sizes (7,200 square feet) are more in line with current housing trends. Even though the lot size is smaller than the surrounding development, density of the development is substantially similar.

It is Planning and Development staff's opinion that the request to rezone to MR-1 with a conditional use to allow single family is consistent with the development patterns of the surrounding area and is in alignment with the vision of the property as set out by the land use plans.



#### **Conditional Use**

MR-1 zoning permits single family residential as a conditional use. Therefore, in order to construct detached homes, a conditional use permit is required. MR-1 states that the development standards of the R-4 district must be followed when developing single family.

Requests for a conditional use shall be approved if the following four conditions are met:

- 1. The proposed use is a conditional use of the zoning district and the applicable development standards established in this zoning ordinance are met.
- 2. The proposed development is in accord with the appropriate plans for the area.
- 3. The proposed development will not have undesirable effects on the surrounding area.
- 4. The proposed development will be in keeping with the existing land use character and physical development potential of the area.

It is staff's opinion that the request meets the four conditions of approval and therefore recommends approval of the request.

#### Variance

Three variances have been requested from the code. Two of the variances, CH 1108.01 and 11.09.02(a), require approval by City Council.

- Variance to CH 1108.01 which requires a final development plan (FDP) for any property other
  than those zoned single family. The property would be rezoned to MR-1 which is a two family
  zoning, therefore it would be required to file an FDP even though the request is for single family.
  This appears to be an oversight in the code. The code should require an FDP for all projects
  except single family. The applicant intends to file a plat in-lieu of the FDP.
- Variance to CH 1109.02(a) which requires streets to be dedicated to public use. The developer proposes to have private streets.
- 3. Variance to CH 1145.05(a) which requires lots to front a public street. The developer proposes to have private streets.

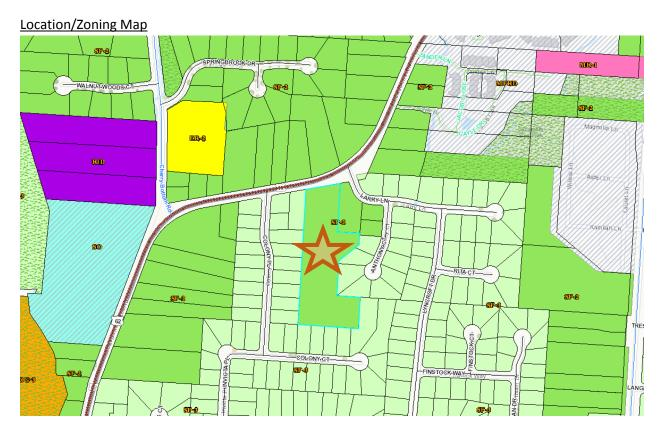
Planning Commission shall not grant a variance unless it finds that all of the following conditions apply to the case in question:

- a) There are special circumstances or conditions applying to the land, building or use referred to in the application.
- b) The granting of the variance is necessary for the preservation and enjoyment of substantial property rights.
- c) The granting of the application will not materially affect adversely the health or safety of persons residing or working in the neighborhood of the proposed use and will not be materially



detrimental to the public welfare or injurious to property or improvements in such neighborhood.

Staff does not object to the requested variances. Private streets can be advantageous to the City as it reduces our costs associated with providing services to residential development. The developer proposes to file a plat instead of an FDP. This appears to be the proper permitting path for this type of development as the code states that single family zonings are exempt from the FDP process. Technically the zoning category requested is not a single family zoning but rather a two family zoning. The platting process is more appropriate than an FDP to capture lot size, location, etc.



Respectfully Submitted By: Michael Blackford, AICP Deputy Director

# Area Commission Feedback

# **Gahanna Area Commission Framework**

# COMMISSION FEEDBACK CRITERIA

Project name: Paulino Place	Meeting date:	8/2/	18		
Project type:	Reviewer name	· e:			
□ Annexation	B	owers			
☐ Conditional Use		0440.			
	Reviewer status	s:			
□ Other	☑ Commission				
MR-1 w/ conditional use  La 2 Family (duplex)  Does the scale and use of the proposal fit the conte		1.			
Does the scale and use of the proposal fit the conte	ext of the surrou	ındina neiah	harhaad?	i	
Managed and use of the proposal in the conte	sat of the surfet	maing neigh	borriood:		
V	- ensi	100 +	ree	pr	estria
How would you improve the proposal as submitted	2 - ensi	v cc ·		1	
Sidewalles		Anna t	- 1 Day	.00	1
Sidewartes			100000 A. 10000 A.		,
	- I like	hon	to her	Africa	hor
What do you see as some of the outcomes of the p		W O'N		2/01	,C ,C
		10/	0000		
better use of underde	uce for	1 and	1	)	
the use of underde	cot colors a	lan			
What are your overall comments or suggestions?			1		
this is the same Spanovich property o project would have	acrea	al a	1 the	2	
Cranovich property o	, tay	(or +	this	/51	nilar
project would have	Lit Sho	10 for		1	
Please rate the following aspects of the proposal fits level of appropriateness or inappropriatess for icontext and for the City of Gahanna:			ry approp and desi		N/A
context and for the only of canamia.	1	2 3	4	5	
Pedestrian friendliness - 18 Sidewal L		_	1/	•	
Scale					
Compatibility with surrounding uses					
Vehicular circulation					1/
Traffic impact on neighboring streets			1/		

# **Gahanna Area Commission Framework**

# COMMISSION FEEDBACK CRITERIA

Project name: Me	eting date	e: 8/	/2/	18	ø	
Project type: Re	viewer na	me:				
□ Annexation	John.		0	el.		
☐ Conditional Use		X	) lice			
	viewer sta	atus://				
	☐ Commission Member ☐ General Public					
Does the scale and use of the proposal fit the context	of the sur	rounding	g neigh	borhood	1?	
How would you improve the proposal as submitted?	-					
What do you see as some of the outcomes of the property and in come for	oosal?					
What are your overall comments or suggestions?	grou	, m	or p			
Please rate the following aspects of the proposal for its level of appropriateness or inappropriatess for its context and for the City of Gahanna:	Not apport desi	propriate rable	e Ve	ery appro		N/A
	1	2	3	4	5	
Pedestrian friendliness				X		
Scale					X	
Compatibility with surrounding uses					X	
Vehicular circulation					X	
Traffic impact on neighboring streets				X		

# Gahanna Area Commission Framework

# COMMISSION FEEDBACK CRITERIA

Project name: Pauline Place	Meeting date August		8		y A.	
Project type:  ☐ Annexation ☐ Conditional Use ☐ Zoning Change (rezoning) ☐ Other	Reviewer name:  Diana H. Redman  Reviewer status:  Commission Member  General Public					
Does the scale and use of the proposal fit the cor		rounding	g neigh	borhood	1?	
Those detail on some of the "a thou cusure that Could Manager What do you see as some of the outcomes of the Could be positive,  What are your overall comments or suggestions?  Basically has ment. Not so	proposal?	foud	- wrl	l be 1	eolezga	
Some concern over traffic from	n Subder	4con	gour	) in/8	get y	lo
Please rate the following aspects of the proposa its level of appropriateness or inappropriatess for context and for the City of Gahanna:	ess for its or desirable and desirable					
	<del>\</del> 1	-	3	_	$\longrightarrow$	N/A
	<del>-</del>	2	3	4	sirable 5	N/A
Pedestrian friendliness	<del>-</del>	-	3	_	$\longrightarrow$	N/A
Pedestrian friendliness Scale	<del>-</del>	-	3	4	$\longrightarrow$	N/A
Pedestrian friendliness	<del>-</del>	-	3	4	$\longrightarrow$	N/A

#### Michael Blackford

From: Jordan Fromm < jfromm@valuerecovery.com>

**Sent:** Friday, July 20, 2018 4:14 PM

To: Michael Blackford

**Subject:** RE: Area Commission #3 Meeting August 2nd

Categories: Public Hearing Item

#### Good afternoon sir!

I have a tight schedule that day. In the event I am not able to make it, I have the following observations and concerns:

- This is very clearly a residential area, and I believe that SFR is the highest and best use. I don't see any other use besides residential, agricultural, or parkland being compatible—particularly with this parcel being landlocked by single family residential.
- I am not pleased with the density. I believe it should be developed at the same SFR/acre as its surrounding neighborhoods.

From: Michael Blackford < Michael. Blackford@gahanna.gov>

Sent: Friday, July 20, 2018 3:58 PM

To: Carla Williams-Scott (crws40@aol.com) <crws40@aol.com>; Diana Redman (toddyr@aol.com) <toddyr@aol.com>; Gina Karasneh (ginakarasneh@gmail.com) <ginakarasneh@gmail.com>; Jay Mantle (mulhenny@gmail.com) <mulhenny@gmail.com>; John Spinelli <spincohio@gmail.com>; John Williams (johnwill5k@att.net) <johnwill5k@att.net>; Jordan Fromm <jfromm@valuerecovery.com>; Mallory Sribanditmongkol (malloryalexin@gmail.com) <malloryalexin@gmail.com) <mseidelmann@gmail.com) <mseidelmann@gmail.com>; Morisa Bowers (merisa.bowers@gmail.com) <merisa.bowers@gmail.com>; Ron Smith <rsmith@sohproductions.com>

Subject: Area Commission #3 Meeting August 2nd

#### Good afternoon,

We have an item for consideration for the August 2<sup>nd</sup> meeting. This item is time certain for 6:00 pm. It is a rezoning request at 488 Johnstown Road (between Colony Place and Larry Lane).

#### August 2 Agenda

Let me know if you have any questions. Please feel free to send me an email with any comments about the request if you can't make it to the meeting. Thanks.

When: 6:00 pm, August 2<sup>nd</sup>

Where: City Hall, Committee Room

What: Residential Rezoning

#### MICHAEL BLACKFORD, AICP

**Deputy Director** 

#### Department of Planning & Development



200 S. Hamilton Rd. Gahanna, Ohio 43230 614-342-4029 614-342-4129 (fax) michael.blackford@gahanna.gov www.Gahanna.gov







