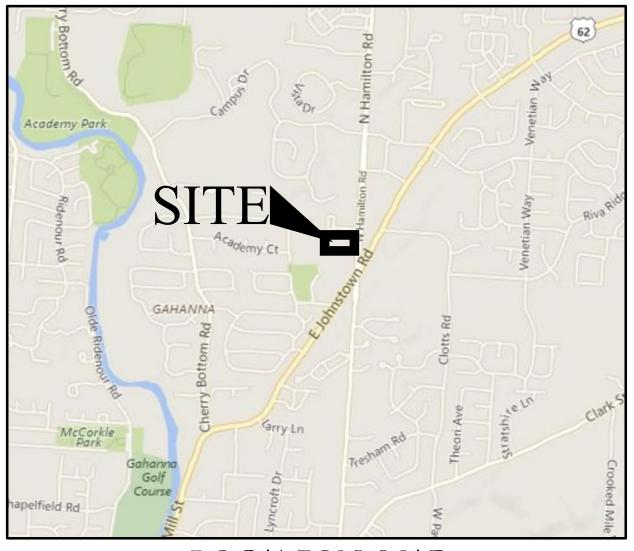
## RECEIVED 6/14/2017



LOCATION MAP

### SITE STATISTICS

PROP. PARKING SPACES: 2	06 19 0
TOTAL ON-SITE PARKING: 43	35 SPACES
	<19' '80' L.F. of 25' Drive Lanes
EXISTING ZONING: RID	– Restricted Institutional District
SITE ADDRESS: 817 N Hami Gahanna, Of	

INTERIOR LANDSCAPE REQUIREMENTS New Pavement Area: 68,824 Sq. Ft. Green Space Required: 3,441 Sq. Ft. (5%) Green Space Provided: 9,000 Sq. Ft. Landscape Trees Req'd: 34 Trees Total (See Landscape Plan on Page 2)

### NOTES

Note "A" - All of the One Church Site is located within the Flood Hazard Zone X as shown on the Federal Emergency Management Agency Flood Insurance Rate Map, Map Number 39049C0211 K, effective date June 17, 2008.

Note "B"— All Open Space and Paved areas are to owned and maintained by One Church.

## TABLE OF CONTENTS

Certificate of Appropriateness Plan	_	Page 1
Landscape Plan	_	Page 2
Lighting Plan	_	Page 3
Existing Tree Buffer Plan	—	Page 4

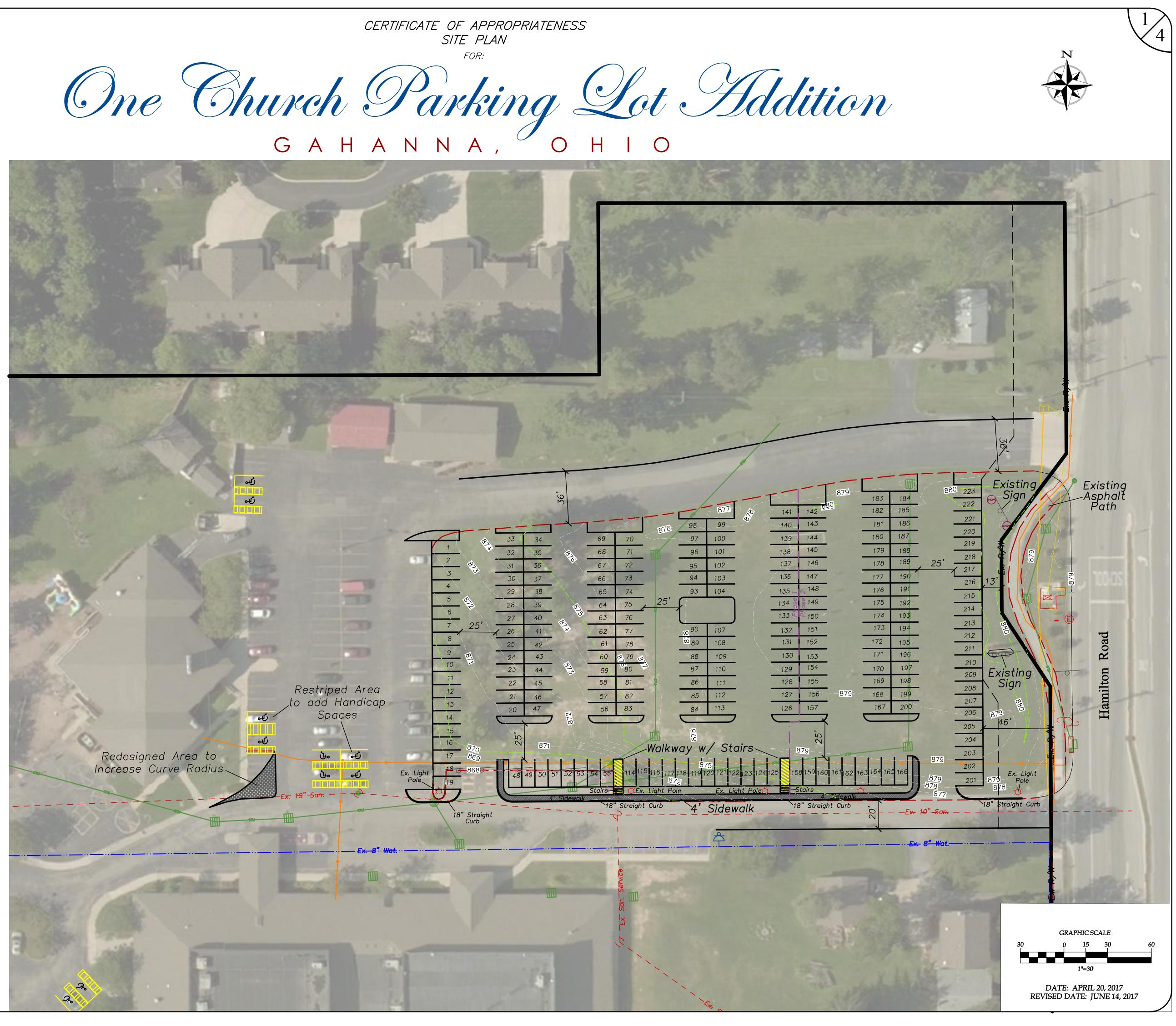
Prepared for:



817 N Hamilton Road Gahanna, Ohio 43230 Ph: (614) 471–6221

Prepared By: T A 7 WATCON

CONSULTING ENGINEERS & SURVEYORS 83 Shull Avenue Gahanna, Ohio 43230 Ph. (614) 414–7979






# RECEIVED 6/14/2017



One



Symbol Label Qty Catalog Number Description Lamp File Lumens LLF   153 SERIES 250W MH LED 250 WATT BULB 450,05M,00 00500 0.05									
	Symbol	Label Qty	Catalog Number	Description	Lamp	File	Lumens	LLF	Watts
A 25 153 25M R3 SG TYPE 3 MED CUTOFF 153_25M_R3_ 20500 0.95 SG.ies		A 25	153 25M R3 SG	153 SERIES 250W MH TYPE 3 MED CUTOFF	LED 250 WATT BULB	153_25M_R3_ SG.ies	20500	0.95	310

STATISTICS						
Description	Symbol	Avg	Мах	Min	Max/Min	Avg/Min
Calc Zone #1	+	2.7 fc	13.5 fc	0.5 fc	27.0:1	5.4:1

			Location						Aim	
No.	Label	Х	Y	Z	МН	Orientation	Tilt	Х	Y	Z
1	А	756.0	311.4	17.0	17.0	184.1	0.0	756.0	311.4	0.0
2	А	906.1	303.8	17.0	17.0	183.8	0.0	906.1	303.8	0.0
3	А	961.1	300.1	17.0	17.0	183.3	0.0	961.1	300.1	0.0
4	А	1136.3	286.5	17.0	17.0	182.5	0.0	1136.3	286.5	0.0
5	А	1043.3	294.3	17.0	17.0	183.6	0.0	1043.3	294.3	0.0
6	А	760.6	448.9	17.0	17.0	94.8	0.0	760.6	448.9	0.0
7	А	1174.4	542.2	17.0	17.0	180.9	0.0	1174.4	542.2	0.0
8	А	1032.3	542.2	17.0	17.0	178.3	0.0	1032.3	542.2	0.0
9	А	953.2	532.5	17.0	17.0	173.1	0.0	953.2	532.5	0.0
10	А	878.6	527.2	17.0	17.0	180.6	0.0	878.6	527.2	0.0
11	А	820.0	527.3	17.0	17.0	180.0	0.0	820.0	527.3	0.0
12	А	886.6	446.0	17.0	17.0	94.8	0.0	886.6	446.0	0.0
13	А	823.9	449.6	17.0	17.0	94.8	0.0	823.9	449.6	0.0
14	А	950.1	451.1	17.0	17.0	94.8	0.0	950.1	451.1	0.0
15	А	1013.5	456.2	17.0	17.0	94.8	0.0	1013.5	456.2	0.0
16	А	755.6	367.9	17.0	17.0	94.8	0.0	755.6	367.9	0.0
17	А	819.3	378.0	17.0	17.0	94.8	0.0	819.3	378.0	0.0
18	А	882.2	374.1	17.0	17.0	94.8	0.0	882.2	374.1	0.0
19	А	945.1	370.2	17.0	17.0	94.8	0.0	945.1	370.2	0.0
20	А	1007.9	366.3	17.0	17.0	94.8	0.0	1007.9	366.3	0.0
21	А	1070.8	362.5	17.0	17.0	94.8	0.0	1070.8	362.5	0.0
22	А	1077.0	461.2	17.0	17.0	94.8	0.0	1077.0	461.2	0.0
23	А	1140.1	461.5	17.0	17.0	-84.8	0.0	1140.1	461.5	0.0
24	А	1133.9	362.8	17.0	17.0	-84.8	0.0	1133.9	362.8	0.0
25	А	835.7	308.1	17.0	17.0	183.8	0.0	835.7	308.1	0.0

LIGHTING PLAN FOR: Church Parking Lot Addition GAHANNA, OHIO

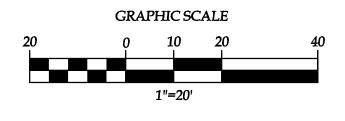
	Hamilton Road
	Hamil

# LEGEND

New Light Poles Existing Light Poles  $\phi$ 







VIEW OF CASTLE PINES CONDOMINIUMS FROM THE PROPOSED PARKING LOT









CASTLE PINES ENTRY DRIVE VIEW OF THE CHURCH

