

Application for Zoning Change
City of Gahanna, Ohio Planning Commission 200 S. Hamilton Road, Gahanna, OH 43230 Phone: (614) 342-4025 **Fax**: (614) 342-4117

*REQUIRED INFORMATION: All correspondence will be addressed to the appl City staff may conduct a site visit prior to a Planning Commission Public Hearing.	icant. Pla	nning Commission members or
*Applicant Name: FRED KENIMER (LAND OWNER'S PROPERTY COORDINATOR)	*Phone:	614.599.7266 (CELL)
*Applicant Address: 626 WAYBAUGH DR, GAHANNA, OH 43230	*Fax:	N/A - USE EMAIL
*Applicant Email: fred@kenimer.net	1 6711	
*Applicant's Relationship to Project: Land Owner Option Holder	C	ont. Purchaser Agent
*Address for proposed Zoning Change: RIDENOUR RD, IMPERIAL RISE # 3, PART OF		
*Parcel ID#(s): 025-013236		creage: 4.19
*Current Zoning: R.I.D.	*Propos	ed Zoning: S.O.
*Proposed Use: OFFICE/SENIOR LIVING FACILITIES		
*Property Owner Name: CHRISTIAN MEETING ROOM, INC	*Phone:	614.493.8445 (CELL)
*Property Owner Address: 326 JAMES RD, GAHANNA, OH 43230	*Fax:	N/A - USE EMAIL
*Contact Name: JON KENIMER, SECRETARY	*Email:	jon.kenimer@sterlinged.org
- Contact Hallo.	Lilian.	jemengenerg
Developer Name:	Phone:	
Developer Address:	Fax:	19
Contact Name:	Email:	<u> </u>
*Applicant's Signature: *Property Owner's Signature: *SUBMISSION REQUIREMENTS: Applications are not complete until all subm	*Date: *Date: ission req	3-4-2015 uirements are received and
 Three (3) 11" x 17" copies of a survey and legal description of the propert For a Limited Overlay or ROD Re-Zoning, three (3) copies of the limitation tex One (1) digital copy of completed application and associated documents. A list of property owners, contiguous and directly across the street, and their in Pre-printed mailing labels for all property owners, contiguous and directly acros Application fee of \$400 for the first acre, \$50 for each additional acre. \$1,000 The property must be posted in accordance with Section 1133.02 within sever application acceptance. The sign shall be consistent with the attached Zoning on the sign must be approved by the Planning and Zoning Administrator (PZA A request for inspection of the Zoning Change Sign must be made to the PZA 	nailing add ss the stro maximum (7) days Change (vation drawings. dresses. eet. of Sign diagram. Information enstallation.
For Internal Use: SunGard File No. PC File No. Public Hearing Date: 5030007 2C-	9 2018 5-CHI 5-CHI 550.0	(Accepted by PZA)

<u>Application for Zoning Change - Additional Submission Requirements</u>

- Street address of the subject property, together with an area map identifying the subject property in relation to surrounding properties.
- The name, signature, and address of the owner of the subject property, a statement of the applicant's interest in the subject property if not the owner in fee simple title, or proof of consent from the property owner.
- The existing and proposed zoning district designation of the subject property.
- A site analysis plan illustrating existing conditions on the site and adjacent properties such as soil conditions; drainage patterns; views; existing buildings; any sight distance limitations; and relationship to other developed sites and access points in the vicinity of the property.
- A conceptual plan demonstrating that the site could be developed with representative uses permitted in the
 requested zoning district meeting requirements for setbacks, wetland buffers, access spacing, any requested
 service drives and other site design factors.
- A written environmental assessment describing site features and anticipated impacts created by the host of uses permitted in the requested zoning district.
- A traffic impact analysis should be provided if any use permitted in the requested zoning district could generate 100 or more peak hour directional trips, or 1,000 or more vehicle trips per day; the traffic study should contrast the daily peak hour trip generation rates for representative use in the current requested zoning district; the determination of representative uses shall be made by the Planning Commission with input from City staff and/or consultants.
- A written description of how the requested zoning meets Section 1133.03 Public Hearing of the zoning ordinance. This can be achieved by addressing the Rezoning Criteria of this application form, which can be completed separately and attached to this form along with the materials listed above.

Rezoning Criteria

The applicant must provide written responses on a separate sheet to demonstrate how the proposed rezoning designation will meet the following criteria in Section 1133.03.

- 1. Consistency with the goals, policies and Land Use Plan of the City of Gahanna, including any corridor plans, or subarea plans. If conditions have changed since the City of Gahanna Land Use Plan was adopted, the consistency with recent development trends in the area shall be followed.
- 2. Compatibility of the site's physical, geological, hydrological, and other environmental features with the potential uses allowed in the proposed zoning district.
- 3. Evidence the applicant cannot receive a reasonable return in investment through developing the property with one (1) of the uses permitted under the current zoning.
- 4. Availability of sites elsewhere in the City that are already zoned for the same proposed uses.
- 5. The compatibility of all the potential uses allowed in the proposed zoning district with the surrounding uses and zoning in terms of land suitability, impacts on the environment, density, nature of use, traffic impacts, aesthetics, infrastructure, and potential influence (a five percent or more material reduction) in the value of existing abutting lands or approved developments.
- 6. The capacity of City infrastructure and services to accommodate the uses permitted in the requested district without compromising the "health, safety, and welfare" of its citizens.
- 7. The apparent demand for the types of uses permitted in the requested zoning district in the City in relation to the amount of land in the City currently zoned to accommodate the demand.

In accordance with Section 1133 of the Codified Ordinances of Gahanna, O as stated above has been recommended for approval by the City on	
This application can now be forwarded to City Council for Final Approval.	
Signature of Planning & Zoning Administrator	Date

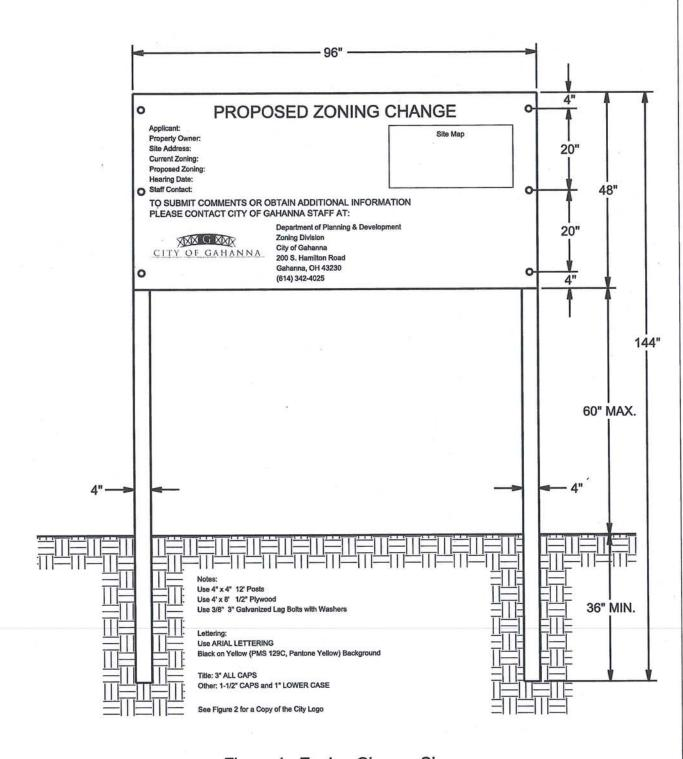


Figure 1. Zoning Change Sign



Figure 2. City Logo

Proximity Report Results

3237609/8227538

The selection distance was 60 feet. The selected parcel was 025-013236.

To view a table showing the <u>9 parcels</u> within the displayed proximity, scroll down.

Get Report

Print Window

Back to Proximity Report

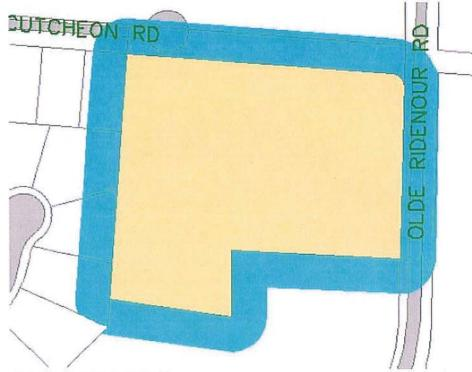


Image Date: Wed Mar 4 11:28:11 2015

Proximity Parcels

- Hint: To copy this report to another program:
 1. Hold down the left mouse button over the top-left corner of the area you want to get.
 2. Drag the mouse to the bottom-left corner of the desired area.

3, Let go of the mouse button,

- 4. Select Edit Copy from the menu bar.
- You can then Paste the report into another application,

Parcel	Owner Name	Address
025-013236	CHRISTIAN MEETING ROOM INC	RIDENOUR RD
025-004340	CITY OF GAHANNA	RIDENOUR RD
025-012711	CITY OF GAHANNA OHIO	MCCUTCHEON RD
025-004803	DRAWDY JEFFREY A TR DRAWDY SUSAN TR	349 RIDENOUR RD
025-004767	FABING KYLE J FABING DANIELLE L	153 MCCUTCHEON RD
025-004791	KELLEY ROBERT W & GEORGIA N	396 ANTCLIFF CT
025-004793	STEFANOV IVAN D VAYNTRAUB ELINA Y	380 ANTCLIFF CT
025-000822	VILLAGE OF GAHANNA	RIDENOUR RD
025-004792	WOLFE MICHAEL D	388 ANTCLIFF CT



4.190 Acres

Situate in the State of Ohio, County of Franklin, City of Gahanna, lying in Quarter Township 1, Township 1, Range 17, United States Military Lands and being part of the 11.026 acre tract conveyed as Reserve "A" of "IMPERIAL RISE PLAT No. 3", a subdivision of record in Plat Book 46, Page 82, to S.S. Realty, LLC by deed of record in Instrument No. 199901290024434, (all references refer to the records of the Recorder's Office, Franklin County, Ohio) and more particularly bounded and described as follows:

BEGINNING at an iron pin found in the southerly right-of-way line of McCutcheon Road at the northwesterly corner of said Reserve "A";

The following (wn (2) courses and distances along said southerly right-of-way line of McCutcheon Road and northerly line of said Reserve "A":

- 1. Thence South 85° 34' 11" East, a distance of 462.88 feet, to an iron pin friund at a point of curvature;
- 2. Theree along the arc of said curve to the right having a central angle of 86° 55° 01", a radius of 20.00 feet and a chord hearing South 42° 06° 40" hast, a chord distance of 27.51 feet, to an iron pin found at a point of langency in the westerly right-of-way line of Ridenour Road and easterly line of said Reserve "A";

Thence South 01° 20' 50" West, a distance of 300.82 feet, along said westerly right-of-way line of Ridenour Road and easterly line of said Reserve "A", to an iron pin set;

The following three (3) courses and distances across said Reserve "A":

- 1. Thence North 87° 21' 03" West, a distance of 292.54 feet, to an iron pin set;
- 2. Thence South 00° 03' 16" West, a distance of 115.30 feet, to an iron pin set;
- 3. Thence North 81° 54' 34" West, a distance of 215.87 feet, to an iron pin set in the westerly line of said Reserve "A":

Thence North 04° 25' 49" East, a distance of 429.58 feet, to the POINT OF BEGINNING. Containing 4.190 acres, more or less.

Subject, however, to all legal rights-of-way and/or easements, if any, of previous record.

from pins set, where indicated, are iron pipes, thirteen sixteenths (13/16) inch inside diameter. thirty (30) inches long with a plastic plug placed in the top bearing the initials EMHT INC.

The bearings in the above description are based on the same meridian as the centerline of McCutcheon Road as shown on the recorded plat of Imperial Rise Plat No. 3 as shown in Plat Book 46, Page 82, Recorder's Office, Franklin County, Ohio, having a bearing of South 85° 34' 11" East.

s, mechwart, hambleton & Tilton, inc.

Janes M. Pearsoll

Registered Surveyor No. 7840

JMP/April, 2003 4.190 acres 30551.dec

CHRISTIAN MEETING ROOM INC

A 501C 3 ENTITY

GAHANNA OH 43230

31-1283918

STEVE SOUTHARD, TREASURER

JON KENIMER, SECRETARY

March 4, 2015

BONNIE GARD, PLANNING & ZONING ADMINISTRATOR

200 S. HAMILTON RD

GAHANNA OH 43230

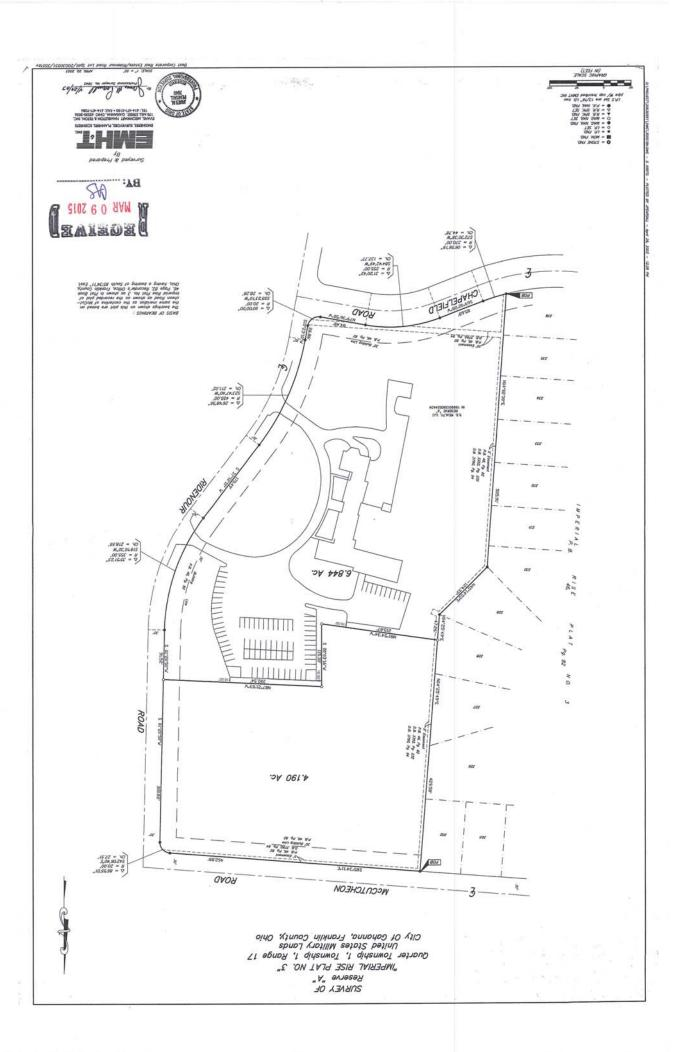
Dear Bonnie:

On behalf of the trustees of Christian Meeting Room, Inc we wish to inform you of our consent to have Fred Kenimer represent us through the process of re-zoning the property on Olde Ridenour Rd. Fred is a member of our church but has no official position but for the purposes of this process will be acting as our Property Coordinator.

Thanks again for your interest and consideration,

Best regards

Jon Kenimer/Secretary





Project Name: Christian Meeting Room, Inc – Fred Kenimer Project Address: Ridenour Rd – Imperial Rise #3, Reserve "A"

Planning and Development

The applicant is requesting to rezone a 4.1 acre parcel from Restricted Institutional District (RID) to Suburban Office (SO). The property was previously rezoned in 2008 from SO to RID, however, the property has never been developed.

The Economic Development Division performs analysis for rezoning requests. While a definitive plan of development has not been identified, the requested zone district of SO should have a substantially greater financial impact than the current zoning of RID. Typical uses within RID consist of religious organizations, public buildings, and schools. Generally speaking, these uses have minimal financial impact to the City. Typical uses within SO include banks, professional and medical offices, and senior living facilities. The change from RID to SO would allow for more intense uses that are consistent with the 2007 Economic Development Plan. Goals of the Plan include maximizing revenue per acre of land development and seeking development proposals that create more jobs.

The requested rezoning adheres to the majority of recommendations within the 2007 Economic Development Plan.

Additional considerations and analysis for rezoning decisions is found within the 2002 Future Land Use Plan and Section 1133.03 of the Planning and Zoning Code. The 2002 Future Land Use Plan provides for a checklist to assist Planning Commission in reaching a decision. Certain answers would not mandate a particular decision. Relevant checklist questions include the following:

1. Is the proposed development consistent with the City's vision?

Staff believes that the proposed rezoning is consistent with the City's vision for this property. The area contains a mix of uses which includes single family residential, group living facilities and park land. While the properties in this area are designated Single Family Residential on the Future Land Use Map, the area is a mix of residential and supporting uses substantially similar to those permitted within the proposed zoning classification.



2. Would the proposed development be contrary to the future land use plan?

The plan provides for a future land use designation of Single Family Residential. The objective of the residential future land use is to promote residential development that provides privacy, and is safe and convenient. While the proposed zoning is not residential, the property was previous zoned for nonresidential uses. The rezoning would restore the previous zoning designation, SO. It should be noted that the adjacent property to south is also zoned SO and located within the residential future land use.

A supporting principle of the residential land use is to maintain the integrity of neighborhoods by locating inconsistent land uses outside of neighborhoods rather than in the interior. While the proposed zoning may not necessarily be incompatible with residential, it will locate nonresidential uses on the perimeter of a residential area rather than within the core.

- 3. Will the change adversely influence living conditions in the surrounding area?
 - a. Create or appreciably increase traffic congestion;
 - b. Seriously impact adjacent areas;
 - c. Seriously affect the natural character of the land to the point of creating potential hazards.

Staff believes the request will not adversely impact adjacent areas or the natural character of the area. Without a definitive plan of development impacts are unknown, however, typical uses within SO do not create an inordinate or unreasonable amount of impacts.

4. Are there reasons why the property cannot be used as it is presently planned or zoned?

The property was rezoned from SO to RID in 2008. Since that time, the property has not been developed. It appears that the redevelopment of the property is limited by the scope of allowed uses within the RID zone district.

1133.03 of the Planning and Zoning Code provides that the following shall be considered:

1. Consistency with the goals, policies and comprehensive land use plan of the City of Gahanna, including any corridor plans, or subarea plans.

The property is not located within any corridor or subarea plans. It is designated Single Family Residential on the 2002 Future Land Use Map. Staff believes the request is consistent with the policies of the land use plan which includes achieving a compact land



use pattern by avoiding leapfrog development. The subject property is adjacent to developed properties and is adjacent to adequate infrastructure to provide services for the intended uses.

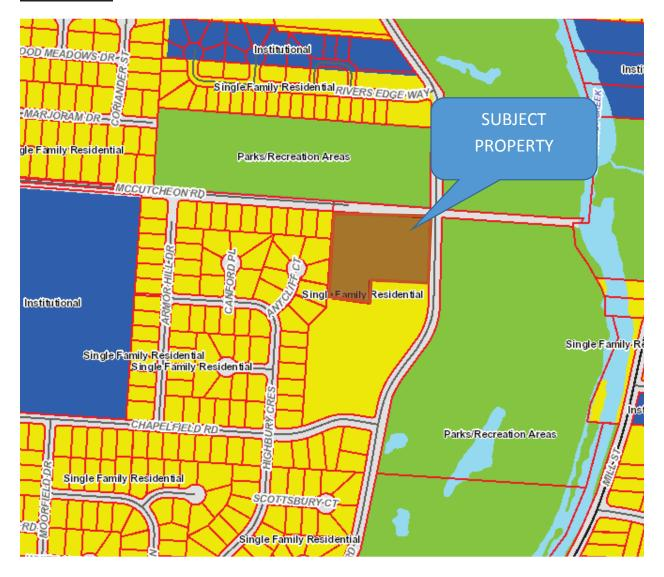
- 2. Compatibility of the site's physical, geological, hydrological, and other environmental features with the potential uses allowed in the proposed zoning district.
 - Staff is of the opinion that potential uses are compatible with the environmental features of the site.
- 3. Availability of sites elsewhere in the City that are already zoned for the proposed use.
 - There are a limited number of properties zoned SO with a high demand for the uses that are permissible.
- 4. The compatibility of all the potential uses allowed in the proposed zoning district with the surrounding uses and zoning in terms of land suitability, impacts on the environment, density, nature of use, traffic impacts, aesthetics, infrastructure, and potential influence in the value of existing abutting lands or approved developments.
 - Staff is of the opinion that the rezoning is compatible and appropriate in this area.
- 5. The capacity of City infrastructure and services to accommodate the uses permitted in the requested district without compromising the "health, safety, and welfare" of its citizens.
 - The request does not appear to create an unsafe situation for neighboring properties or the citizens of the City.
- 6. The apparent demand for the type of uses permitted in the requested zoning district in the City in relation to the amount of land in the City currently zoned to accommodate the demand.
 - Staff is frequently approached regarding the types of uses permissible within the SO zone district. More specifically, the potential for new senior living facilities is frequently requested.

It is staff's opinion the proposed rezoning is consistent with the policies of the 2002 land use plan and Part 11 of the Planning and Zoning Code. Therefore, we recommend approval.



CITY OF GAHANNA

Land Use Map





Zoning Map



Respectfully Submitted By:

Michael Blackford

Deputy Director, Department of Planning & Development



Project Name: Christian Meeting Room, Inc – Fred Kenimer Project Address: Ridenour Rd – Imperial Rise #3, Reserve "A"

The applicant seeks to rezone this 4.19 acre parcel from RID to SO. The parcel was zoned RID (from SO) in 2005 for a potential church or school use, but since that time, the owners found a different location for their needs, and wish to return the parcel to its former SO zoning. The parcel is for sale, and would be much more marketable with an SO zoning.

The parcel to the south is zoned SO (Parkside Recovery Center), and the parcels to the west are zoned SF-3 Single Family Residential. The parcel to the east is zoned Olde Gahanna Recreation.

Respectfully Submitted By:





Project Name: Project Address: Christian Meeting Room, Inc - Fred Kenimer Ridenour Rd - Imperial Rise #3, Reserve "A"

- No Comments from Engineering

Respectfully Submitted By:

Robert S. Priestas

"HERB CAPITAL OF OHIO" 200 SOUTH HAMILTON ROAD, GAHANNA, OH 43230 614-342-4000 PHONE 614-342-4100 FAX WWW.GAHANNA.GOV



Project Name: Christian Meeting Room, Inc – Fred Kenimer Project Address: Ridenour Rd – Imperial Rise #3, Reserve "A"

The site is predominantly Crane (CpA) soil type which has a high infiltration capacity at depths greater than 52" as indicated by the Franklin County soil survey. Redevelopment of the site should consider the use of the existing environmental service these soils can provide.

Respectfully Submitted By: David Reutter, Franklin Soil and Water





Project Name: Christian Meeting Room, Inc – Fred Kenimer Project Address: Ridenour Rd – Imperial Rise #3, Reserve A

The Fire Department does not have any concerns with the zoning change. We will address any developmental, or structural plans when they occur.

Respectfully Submitted By: Stephen Welsh

Mifflin Township Fire Marshal



Project Name: Christian Meeting Room, Inc – Fred Kenimer Project Address: Ridenour Rd – Imperial Rise #3, Reserve "A"

Parks and recreation have no comment on the proposed change.

Respectfully Submitted By: Troy Euton, Deputy Director





Project Name: Christian Meeting Room, Inc – Fred Kenimer Project Address: Ridenour Rd – Imperial Rise #3, Reserve "A"

Service Dept/Engineering comments:

- 1. Sanitary sewer is available on the west side of Old Ridenour. It is an 8 inch line.
- 2. Water is available on the west side of Old Ridenour. It is an 8 inch line.
- 3. Storm detention and water quality design to be per Code Section 1193.
- 4. Erosion Control per Code Section 1195.

Respectfully Submitted By: Jeff Feltz Water Resources Engineer